**REVIEW ARTICLE** 



# A scientometric analysis of ICT-assisted disaster management

Sandeep Kumar Sood<sup>1</sup> · Keshav Singh Rawat<sup>2</sup>

Received: 18 September 2019 / Accepted: 6 January 2021 / Published online: 22 January 2021 © The Author(s), under exclusive licence to Springer Nature B.V. part of Springer Nature 2021

## Abstract

In recent years, natural and manmade disasters such as floods, earthquakes, wildfires, and tsunamis have occurred with human losses and environmental deterioration. Henceforth, to reduce the damage caused by these catastrophic events, the administration and government need to track victims and perform synchronized relief efforts on time at the disaster sites. The promising technologies of Internet communication technology (ICT), like the Internet of things, cloud computing, and data analytics, can assist various phases of disaster management. Moreover, the role of higher education spans all stages of disaster management: preparedness, response, and recovery. As educational and research contributions, higher educational institutes are essentially involved in all the disaster management stages to contribute to society broadly. Henceforth, the scientific analysis of disaster management literature is required to analyze the overall structure and developments in this domain. This study presents a scientometric analysis that evaluates the ICT-assisted disaster management research over the last 15 years (2005-2020). It presents various empirical ways to analyze the evolution, status, and result of ICT-assisted in disaster management research. This study provides extensive insight into the publication growth, citation analysis, collaboration, and keyword co-occurrence analysis for technological trends of the ICT-assisted disaster management research. It identifies key journals, countries, and organizations that significantly contributed to this research domain. Overall, this study presents various patterns, research trends, and collaborations as the basic structure for future research in this field.

**Keywords** Disaster management  $\cdot$  Scientometric  $\cdot$  Internet communication technology (ICT)  $\cdot$  Higher education  $\cdot$  CiteSpace

Sandeep Kumar Sood san1198@gmail.com

Keshav Singh Rawat keshav79699@gmail.com

<sup>&</sup>lt;sup>1</sup> Department of Computer Applications, National Institute of Technology Kurukshetra, Haryana, India

<sup>&</sup>lt;sup>2</sup> Department of Computer Science and Informatics, Central University of Himachal Pradesh, Dharamshala, India

# 1 Introduction

Disasters such as earthquakes, floods, hurricanes, tsunamis, terror attacks, and disease epidemics not only challenge societies but also peril the human's lives, finance, and security with environmental loss (Kaur and Sood 2019; Shan et al. 2019). In 2015, a total of 22,764 live losses were caused by a natural disaster, 110.3 million, and financial losses of US\$ 70.3 in billion worldwide (Debarati et al. 2016). Humans cannot prevent natural disasters, but estimation and preparation can reduce the different perilous consequences and harm of such incidents too much extent. Therefore, organizations and administration of various countries are preparing a move to disaster management. Disaster management is a continuous collaborative procedure involving governments, disaster management agencies, responders, and societies. Disaster management research is demanding due to its significant social and economic implications. Many papers have been published on disaster management related to disaster preparedness, response, and recovery to minimize the disruption and live losses.

In the recent decade, the growth rate of technological innovation in ICT is increasing rapidly, and its application is integrated with interdisciplinary research. With the advancement of ICT in remote sensing, global information systems, satellite communication, Internet of things (IoT), cloud computing, sensor networks, ad hoc network, data mining, and Internet offer approaches to plan and implement risk reduction in disaster (Kamruzzaman et al. 2017). The risk can be reduced using these technologies to design systems in all phases of disaster (preparedness, response, and recovery) (Verrucci et al. 2016). Hence, ICT has a major role in all the phases of disaster management.

Moreover, higher education supports educational and research contributions through ICT technologies to minimize the harm caused by disaster activities. Therefore, higher education institutions are required to take responsibility for disaster-related education, training, and research to build a more responsive professional environment at the time of disaster (Thayaparan et al. 2014).

Despite the large number of publications related to disaster management research, to understand the evolution, status, and result of disaster management research based on ICT published from 2005 to 2020, the research literature of this domain has been quantitatively analyzed. Scientometrics offers various features for quantitative analysis of literature. It also offers improvement and enhancement in the research domain.

The scientometric studies have been performed in different areas such as, Internet of things (Sinha et al. 2019), cloud computing (Heilig and VoAY 2014), big data analytics (Xu and Yu 2019), geographic science (Biljecki 2016), health care (Galetsi and Katsaliaki 2019), and disaster emergency management (Du et al. 2020). The study is unique as no publication covers recent time spam during 2005-2020 and used CiteSpace visualizations. Therefore, scientometric analysis is required to include whole fundamental research in the field of disaster management.

#### 1.1 Focus and objectives

The disaster can be classified into two types: natural and manmade disaster (Barnes et al. 2019). Natural disasters are occurred due to the physical and biotic nature of environmental events. It is classified into three categories: geophysical, meteorological, and biological disaster (Guha-Sapir et al. 2012). A geophysical disaster is caused due to seismic or tectonic activities under the earth. The meteorological disaster is caused due to sudden and destructive variations in the weather conditions in the environment. Biological disasters are caused due to living organisms spread in our environment enormously and source of diseases or epidemic. Catastrophic events cause manmade disasters. However, over time, new categories, i.e., technological disasters come into existence. Technological disasters are occurred due to the breakdown of industrial machinery or technologies. The main foundations related to disaster management research are preparedness, response, and recovery (King 2007).

The core objectives of this paper include (1) to present a scientometric analysis of research in ICT-assisted disaster management from 2005 to 2020, (2) to discover the scientometric features of ICT-assisted disaster management research in various subcategories of disasters, (3) to reveal the significant subcategories, collaborations, and research topics using various scientometric analyses, and (4) to identify influential journals and organizations in the field of ICT-assisted disaster management research.

## 1.2 Contribution

This study identifies the scientometric patterns in the field of ICT-assisted disaster management from 2005 to 2020. The major contributions of this study are: (1) This study contributes to various empirical methods to analyze the evolution, status, and research results in this domain, (2) this paper contributes to analyzing keyword co-occurrence analysis for technological trends of the ICT-assisted disaster management research, and (3) this study contributes to discovering the essential subcategories and research topics in this domain for future research.

The study is organized to depict various aspects of scientometric analysis in ICTassisted disaster management. The remaining paper is depicted as follows. In Sect. 2, data collection, a visualization tool, and methodology are discussed. Section 3 discusses the patterns of research publication. In Sect. 4, the international collaboration of literature is analyzed and discussed. Section 5 discusses the citation analysis of research literature, including top cited documents, influential journals, and institutions. In Sect. 6, the keyword co-occurrence network is analyzed for technological trends. At last, Sect. 7 concludes this study.

## 2 Data collection and methodology

The Scopus core collection is used as the data source for assessing bibliometric data related to disaster management. The Scopus is a leading multidisciplinary database that provides a well-organized structure for categorizing the subject domain (Sahil and Sood 2020). The term "disaster management" was used in the search query for downloading data set from Scopus. The search result is refined by setting the research subject "computer science," the language "English," and publication period from 2005 to 2020 and retrieved a dataset of 3294 documents in CSV (comma-separated values) and RIS (Research Information Systems) file formats using query (TITLE-ABS-KEY ("disaster management") AND PUBYEAR > 2004 AND PUBYEAR < 2021 AND (LIMIT- TO (SUBJAREA, "COMP")) AND (LIMIT-TO (LANGUAGE, "English"))). The detail of the search query is described in Table 1 that used to download the dataset from the Scopus database.

Table 1         Scopus query	Data source	Scopus
	Search query	TITLE-ABS-KEY ("disas- ter management") AND PUBYEAR>2004 AND PUBYEAR<2021 AND (LIMIT- TO (SUBJAREA, "COMP")) AND (LIMIT-TO (LANGUAGE, "English"))
	Quality measure	H-Index, CiteScore, SJR SCImago Journal Rank and Source Normalized Impact per Paper
	Time span	January 2005 to August 2020
	Retrieval time	July 2020 to August 2020
	No of records	3294

## 2.1 CiteSpace

CiteSpace is used in this study to analyze research literature that depicts the structure of scientific knowledge in terms of analysis and visualization of data to express various knowledge graphs. It is a Java-based free tool and available on the Internet (Chen 2019). The other most common softwares for visualization are VOSviewer (van Eck and Waltman 2010, 2014), Gephi tool (Jacomy et al. 2014), and SciMAT(Cobo et al. 2012). However, CiteSpace is a more powerful software that uses betweenness centrality (BC) to recognize the pivot points of literature. In CiteSpace, users can set the analysis duration of the research publication, thresholds, and many other options. CiteSpace visualization is depicted as nodes and links, where nodes represent authors, journals, nations, keywords, organizations, and others, and links represent the relationship among them. In visualization, the large node depicts publication / citation frequency, and the nodes having a purple ring and red inner ring represent centrality measure and the burst of research, respectively (Chen and Wu 2017; Chen 2017). In this study, two types of analysis networks are visualized using the CiteSpace: international collaboration and keyword co-occurrence. The various parameters of CiteSpace, such as time duration, type of node, link, threshold selection, and pruning algorithms, are to be set during the execution of international collaboration and keyword co-occurrence analysis (Huang et al. 2020; Song et al. 2016). The parameter settings of CiteSpace for international collaboration analysis were fixed as: (a) time slicing: January 2005–August 2020, years per slice: 01; (b) type of node: country; (c) selection criteria: g-index (scale factor k = 25); (d) pruning: none; and (e) other parameters: default value. The parameter settings of CiteSpace for keyword co-occurrence analysis were fixed as: (a) time slicing: January 2005-August 2020, years per slice: 01; (b) type of node: keyword; (c) selection criteria: g-index (scale factor k = 10); (d) pruning: pathfinder; and (e) other parameters: default value

## 3 Publication pattern

The growth and trends in the 3294 documents retrieved through the Scopus database of the various subcategories of the disaster of the last 15 years are shown in Fig. 1. As can be seen from the figure, the quantity of documents on disaster management has experienced

slow growth at the beginning (2005–2010) and rapid growth after that (2011–2020). Earthquake (928) and flood (833) subcategories have the maximum number of documents with rapid growth from 2012 to 2020. The number of documents in the disease epidemic subcategory is increased after the COVID-19 pandemic. Figure 1a represents the growth trends in the categories of disaster management, and the geophysical and hydro-meteorological disaster have identified the maximum share of articles during 2005–2020. Figure 1b shows the trends in the subcategories of hydro-meteorological disaster and identified flood followed by the cyclone are the two leading subcategories. Figure 1c depicts the growth in the geophysical category with an earthquake subcategory contains the maximum number of occurrences. Figure 1d, e, f depicts the growth of publication in the biological, technological, and humanistic subcategories, respectively.

# 4 International collaborations

In this section, the international collaboration of literature is analyzed using the CiteSpace visualization map. Figure 2 depicts the collaboration network among various contributed countries related to disaster management literature from 2005 to 2020 with 58 nodes and

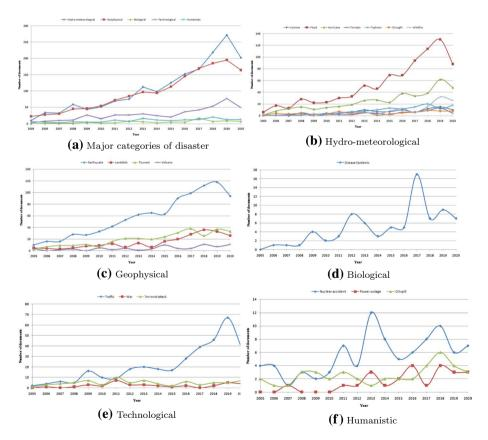


Fig. 1 Publication growth of various categories of ICT-assisted disaster management literature from 2005 to 2020

342 links. In a network, each node depicts a nation, and node size represents the quantity of publication contribution through the individual nation. After analyzing the network, it is observed that most of the countries belong to Europe, North America, and Asia are the pivot point of this research domain and containing higher betweenness centrality. The top leading contributed countries in this field are listed in Table 2. As shown in the table, India (544) and USA (499) are the top contributors in this research domain. The USA (0.39) has the most betweenness centrality, followed by India (0.30) and Japan (0.18). Moreover, it is also identified that both developed and developing nations are actively participating in this research domain.

# 5 Citation analysis

In this paper, the impact and importance of the research are determined by citation counts and normalized citation impact index (NCII). The NCII is defined as the ratio between citation counts per document and the publication longevity in Eq. 1 (Kaur and Sood 2020).

$$NCII = \frac{\text{citation counts per document}}{\text{publication longevity}}$$
(1)

The year-wise citation analysis of disaster management research literature from 2005 to 2020 is shown in Fig. 3. The total citation count, average citations per publication, and h-index are 26219, 7.95, and 63, respectively. The received citation count is increased during 2005–2020 that shows the significance of this research area.

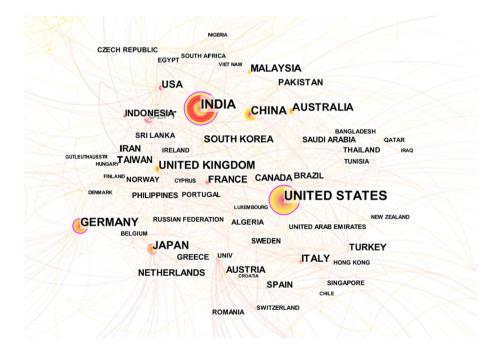


Fig. 2 Collaboration network of different countries

Table 2         Top ten most productive	Rank	Country name	n	n (%)	BC
nations					
	1	India	544	16.51	0.31
	2	USA	499	15.15	0.39
	3	Germany	282	8.56	0.3
	4	China	258	7.83	0.09
	5	Japan	209	6.34	0.18
	6	UK	193	5.86	0.09
	7	Australia	155	4.71	0.04
	8	Malaysia	119	3.61	0.06
	9	Italy	111	3.37	0.11

France

95

2.88

10

## 5.1 Citation output

Figure 4 shows the category-wise citation counts trends of disaster management literature from 2005 to 2020. Figure 4a depicts the citation distribution among various categories of disaster, such as hydro-meteorological (44.0%), geophysical (36.3%), biological (2.6%), technological (11.6%), and humanistic (5.4%). After analyzing citations of Fig. 4b, it has been found that the publication of flood subcategory received the highest citation (40.3%), followed by the hurricane (29.3%) and wildfire (12.1%). The subcategory of the earthquake possesses the highest percentage of citation (66.6%) among other subcategories, as shown in Fig. 4c. Figure 4d shows the citation trend of the biological category, and after 2014, the rapid growth has been noticed in the received citations. The subcategory of traffic accidents (84.6%) in Fig. 4e and subcategory of nuclear accidents (61.9%) possess the maximum citation counts. The analysis depicts that the subcategory of the earthquake, flood, and traffic accidents have received the highest citation counts among all the subcategories, which show the significance and impact of research in this field.

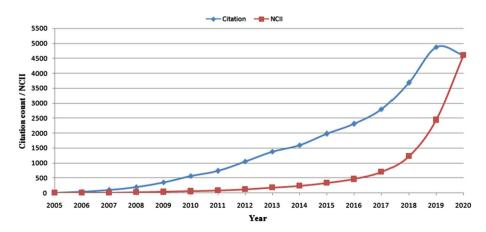


Fig. 3 Trends of citation counts and NCII

0.11

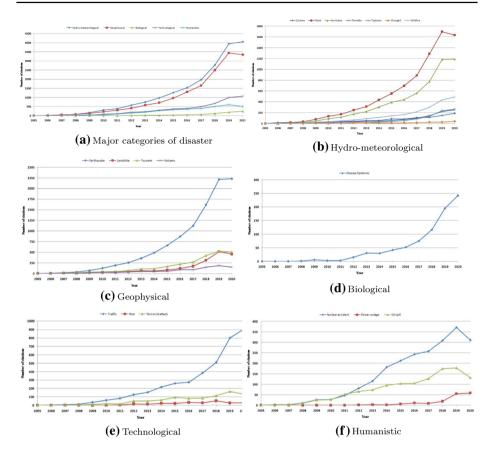


Fig. 4 Category-wise citation trends of ICT-assisted disaster management literature from 2005 to 2020

#### 5.2 Highly cited documents

The analysis of the highly cited documents assists in identifying the base literature of research. In this section, the influential documents are identified based on the received citation counts, and their NCII in the field of ICT-assisted disaster management research from 2005 to 2020. Table 3 lists the top 30 most cited documents based on citation counts and NCII with attributes document title, author name, source title, year, citation, and NCII. The NCII is utilized to eliminate the temporal effect of citations counts and compare publications from different years. After analyzing Table 3, it is observed that 47% of publications are related to survey and review based on the list that helps to identify the fundamental structure of research. Moreover, the analysis identifies these core works of literature and is divided into the following areas-artificial intelligence, Internet of things, wireless sensor networks, crowdsourcing, remote sensing, social network analysis, unmanned aerial vehicles, satellite, and social media. Table 3 lists the most cited documents "A survey on clustering algorithms for wireless sensor networks" published by Computer Communications (Abbasi and Younis 2007) followed by "OR/MS research in disaster operations management" (Altay and Green 2006) and "People at risk of flooding: Why some residents take precautionary action while others do not" published by Natural Hazards (Grothmann and

1 "A s see see see and	"A survey on clustering algorithms for wireless sensor networks" "OR/MS research in disaster operations manage- ment" "People at risk of flooding: Why some residents take precautionary action while others do not" "Satellite remote sensing of earthquake, volcano, flood, landslide and coastal inundation hazards" "CityGML—Interoperable semantic 3D city	Abbasi and Younis (2007)		2007 1629	000,	
<u> </u>	R/MS research in disaster operations manage- nent" eople at risk of flooding: Why some residents ake precautionary action while others do not" atellite remote sensing of earthquake, volcano, lood, landslide and coastal inundation hazards" ityGML—Interoperable semantic 3D city	A 14000 (1000) (1000)	"Computer Communications"		1629	116
	sople at risk of flooding: Why some residents ake precautionary action while others do not" atellite remote sensing of earthquake, volcano, lood, landslide and coastal inundation hazards" ityGML—Interoperable semantic 3D city	Allay and Oreen (2000)	"European Journal of Operational Research"	2006	853	56.87
	atellite remote sensing of earthquake, volcano, lood, landslide and coastal inundation hazards" ityGML—Interoperable semantic 3D city	Grothmann and Reusswig (2006)	"Natural Hazards"	2006	583	38.86
Ψ	ityGML—Interoperable semantic 3D city	Tralli et al. (2005)	"ISPRS Journal of Photogrammetry and Remote Sensing"	2005	310	19.38
5 "Cit	models"	Groger and Plumer (2012)	"ISPRS Journal of Photogrammetry and Remote Sensing"	2012	299	33.22
6 "Čr O su tec	"Crowdsourcing, citizen sensing and sensor web technologies for public and environmental health surveillance and crisis management: Trends, OGC standards and application examples"	Boulos et al. (2011)	"International Journal of Health Geographics"	2011	287	28.7
He'' 7 M	'Help from the Sky: Leveraging UAVs for Disaster Erdelj et al. (2017) Management''	Erdelj et al. (2017)	"TEEE Pervasive Computing"	2017	276	69
8 ,Co ,ee	Communication challenges in emergency response"	Manoj and Baker (2007)	"Communications of the ACM"	2007	273	20
9 'Fal im	"Faking sandy: Characterizing and identifying fake images on twitter during hurricane sandy"	Gupta et al. (2013)	"WWW 2013 Companion—proceedings of the 22nd international conference on World Wide Web"	2013	249	31.13
10 "Ex <sub>j</sub> tic ap	"Experimental results in multi-UAV coordina- tion for disaster management and civil security applications"	Maza et al. (2011)	"Journal of Intelligent and Robotic Systems: Theory and Applications"	2011	216	21.6
11 "Ev of	Evacuation transportation modeling: An overview of research, development, and practice"	Murray-Tuite and Wolshon (2013)	"Transportation Research Part C: Emerging Tech- nologies"	2013	205	25.63
12 "Ch na re:	"Challenges and obstacles in sharing and coordi- nating information during multi-agency disaster response: Propositions from field exercises"	Bharosa et al. (2010)	"Information Systems Frontiers"	2010	196	17.82

S. no.Document tideAuthorsSource tideYearCatationNCII13"CropScape: A Web service based application for exploring and disseminating US conterninous geospatial cropland data products for decision support"Han et al. (2012)"Computers and Electronics in Agriculture"201219421.5614"The case for technology in developing regions" support"Brewer et al. (2005)"Computers and Electronics in Agriculture"201219421.5615"The case for technology in developing regions"Brewer et al. (2005)"European Journal of Operational Research"200318715.5516"A review of volumeered geographic informationSadatseresht et al. (2017)"International Journal of Geographical Information201717543.7517"Tandern-L: A Highly Innovative Bistatic SARMoreira et al. (2015)"International Journal of Geographical Information201717543.7517"Tandern-L: A Highly Innovative Bistatic SARMoreira et al. (2015)"International Journal of Geographical Information201717523.6517"Tandern-L: A Highly Innovative Bistatic SARMoreira et al. (2015)"International Journal of Geographical Information201717523.6518"A geographic approach for combining socialde Albuquerque et al. (2015)"International Journal of Geographical Information20181742918"A geographic approach for combining socialde Albuquerque et al. (2015)"International Journal of Geographical Information2018175 <td< th=""><th>Table.</th><th>Table 3 (continued)</th><th></th><th></th><th></th><th></th><th></th></td<>	Table.	Table 3 (continued)					
"CropScape: A Web service based application for exploring and disseminating US conterminous geospatial cropland data products for decision support"The case for technology in developing regions"In a tet al. (2012)194"The case for technology in developing regions"Brewer et al. (2005)"Computers"2005187"The case for technology in developing regions"Brewer et al. (2005)"Computers"2005187"The case for technology in developing regions"Brewer et al. (2015)"European Journal of Operational Research"2005187"A review of volunteered geographic informationSenaratue et al. (2015)"International Journal of Geographical Information2017175"A review of volunteered geographic informationSenaratue et al. (2015)"International Journal of Geographical Information2017175"Tandem-L: A Highly Innovative Bistatic SARMoreira et al. (2015)"International Journal of Geographical Information2017175"Tandem-L: A Highly Innovative Bistatic SARMoreira et al. (2015)"International Journal of Geographical Information2017175"Tandem-L: A Highly Innovative Bistatic SARMoreira et al. (2015)"International Journal of Geographical Information2017175"Tandem-L: A Highly Innovative Bistatic SARMoreira et al. (2015)"International Journal of Geographical Information2017175"Science""Geoscience and Remote Sensing Magazine"2018167176"Science""Geoscience and Remote Sensing Magazine"2018167"Science""Geoscience and	S. no.	Document title	Authors	Source title	Year	Citation	NCII
"The case for technology in developing regions"Brewer et al. (2005)"Computer"2005193"Evacuation planning using multiobjective evolu- tionary optimization approach"Brewer et al. (2009)"European Journal of Operational Research"2005193"Taveiew of volunteered geographic informationSenaratne et al. (2017)"Turenational Journal of Operational Research"2007175"A review of volunteered geographic informationSenaratne et al. (2017)"International Journal of Geographical Information2017175"A review of volunteered geographic informationSenaratne et al. (2015)"International Journal of Geographical Information2017175"Tandem-L: A Highly Innovative Bistatic SARMoreira et al. (2015)"International Journal of Geographical Information2017175"Tandem-L: A Highly Innovative Bistatic SARMoreira et al. (2015)"International Journal of Geographical Information2017175"Tandem-L: A Highly Innovative Bistatic SARMoreira et al. (2015)"International Journal of Geographical Information2017175"Tandem-L: A geographic approach for combining socialde Albuquerque et al. (2015)"International Journal of Geographical Information2015174"Social network analysis: characteristics of onlineKim and Hastak (2018)"International Journal of Information Manage-2018165"Social networks after a disaster"Noyan (2012)"Openational Journal of Information Manage-2018165"Risk-averse two-stage stochastic programmingNoyan (2012)"Computers and Operations Re	13	"CropScape: A Web service based application for exploring and disseminating US conterminous geospatial cropland data products for decision support"	Han et al. (2012)	"Computers and Electronics in Agriculture"	2012		21.56
<ul> <li>"Evacuation planning using multiobjective evolu- tionary optimization approach"</li> <li>"Evacuation planning using multiobjective evolu- tionary optimization approach"</li> <li>"A review of volunteered geographic information</li> <li>"Tandem-L: A Highly Innovative Bistatic SAR</li> <li>"Tandem-L: A Highly Innovative Bistatic Surface"</li> <li>"Tandem-L: A Highly Innovative Bistatic Surface"</li> <li>"Tandem-L: A Highly Innovative Bistatic Surface"</li> <li>"Social networks after a disaster"</li> <li>"Social networks after a disaster"</li> <li>Social networks after a disaster management"</li> <li>Noyan (2012)</li>     &lt;</ul>	14	"The case for technology in developing regions"	Brewer et al. (2005)	"Computer"	2005	193	12
"A review of volunteered geographic informationSenatme et al. (2017)"International Journal of Geographical Information2017175quality assessment methods""Tandem-L: A Highly Innovative Bistatic SARMoreira et al. (2015)"International Journal of Geographical Information2017175"Tandem-L: A Highly Innovative Bistatic SARMoreira et al. (2015)"EEE Geoscience and Remote Sensing Magazine"2015174Mission for Global Observation of DynamicProcesses on the Earth's Surface""A geographic approach for combining socialde Albuquerque et al. (2015)"International Journal of Geographical Information2015174"A geographic approach for combining socialde Albuquerque et al. (2015)"International Journal of Geographical Information2015172"Social network analysis: characteristics of onlineKim and Hastak (2018)"International Journal of Information Manage-"2018165"Risk-averse two-stage stochastic programmingNoyan (2012)"Computers and Operations Research"2012162	15	"Evacuation planning using multiobjective evolu- tionary optimization approach"	Saadatseresht et al. (2009)	"European Journal of Operational Research"	2009	187	15.58
<ul> <li>"Tandem-L: A Highly Innovative Bistatic SAR Moreira et al. (2015)</li> <li>"Tandem-L: A Highly Innovative Bistatic SAR Moreira et al. (2015)</li> <li>"Instended observation of Dynamic Processes on the Earth's Surface"</li> <li>"A geographic approach for combining social media and authoritative data towards identifying useful information for disaster management"</li> <li>"Social network analysis: characteristics of online Kim and Hastak (2018)</li> <li>"International Journal of Information Manage- 2018 165 ment"</li> <li>"Total networks after a disaster"</li> <li>"Risk-averse two-stage stochastic programming Noyan (2012)</li> <li>"Computers and Operations Research"</li> <li>2012 162</li> </ul>	16	"A review of volunteered geographic information quality assessment methods"	Senaratne et al. (2017)	"International Journal of Geographical Information Science"	2017	175	43.75
<ul> <li>"A geographic approach for combining social de Albuquerque et al. (2015) "International Journal of Geographical Information 2015 172 media and authoritative data towards identifying useful information for disaster management"</li> <li>"Social network analysis: characteristics of online Kim and Hastak (2018) "International Journal of Information Manage- 2018 165 ment"</li> <li>"Risk-averse two-stage stochastic programming Noyan (2012) "Computers and Operations Research" 2012 162 with an application to disaster management"</li> </ul>	17	"Tandem-L: A Highly Innovative Bistatic SAR Mission for Global Observation of Dynamic Processes on the Earth's Surface"	Moreira et al. (2015)	"TEEE Geoscience and Remote Sensing Magazine"	2015		29
"Social network analysis: characteristics of online Kim and Hastak (2018) "International Journal of Information Manage- 2018 165 social networks after a disaster" "Risk-averse two-stage stochastic programming Noyan (2012) "Computers and Operations Research" 2012 162 with an application to disaster management"	18	"A geographic approach for combining social media and authoritative data towards identifying useful information for disaster management"	de Albuquerque et al. (2015)	"International Journal of Geographical Information Science"	2015	172	28.67
"Risk-averse two-stage stochastic programming Noyan (2012) "Computers and Operations Research" 2012 162 with an application to disaster management"	19	"Social network analysis: characteristics of online social networks after a disaster"	Kim and Hastak (2018)	"International Journal of Information Manage- ment"	2018	165	55
	20	"Risk-averse two-stage stochastic programming with an application to disaster management"	Noyan (2012)	"Computers and Operations Research"	2012		18

🙆 Springer

Reusswig 2006). Abbasi and Younis (2007) received the maximum citations of 1629 with NCII value 116. Altay and Green (2006) and Grothmann and Reusswig (2006) have citations 853 and 583, respectively. The top cited article Abbasi and Younis (2007) has studied related to employability of wireless sensor networks in disaster management, security surveillance, combat field, and others. It surveys various clustering techniques for wireless sensor networks, their features, objectives, complexities, and their comparison based on cluster stability, convergence rate, and location awareness. Altay and Green (2006) surveyed the literature related to OR/MS to recognize publication trends and issues for future research. Grothmann and Reusswig (2006) studied self-protective behavior, risk, and possible consequences during the flood.

## 5.3 Influential journals

The choice of the correct journal affects the reach and impact of scientific writing. Henceforth, it is essential to assess journal influence in the research domain. In this paper, citation information is used to evaluate the influence of journals in ICT-assisted disaster management research literature. Table 4 represents the highly cited journals of various categories of disaster management with their document frequency (n), publication share (n%), total citation counts (TC), citations/publication (TC/n), and impact factor (IF). The impact factor is the most commonly used scientometric measure that is determined by evaluating the average citations received in the two preceding years by the journal. Moreover, the average citation (TC/n) is used to determine the impact of a journal with different research areas. Therefore, IF and TC/n are used to determine the impact of a journal related to disaster management. As given in Table 4, the European Journal of Operational Research and Natural Hazards are top cited journals in hydro-meteorological, Geophysical, Biological, and Humanistic category. The hydro-meteorological category has "European Journal of Operational Research" (1595) with an impact factor of 4.21 followed by "Natural Hazards" (845) with an impact factor of 2.42 as highly cited journals. "European Journal of Operational Research" and "Natural Hazards" have citations (1567, 956), (169,146), (882,165) for Geophysical, Biological, and Humanistic categories, respectively. The technological category has "European Journal of Operational Research" (1194) and "Transportation Research Part C: Emerging Technologies" (381) as the most cited journals. The highest impact factor hold by "IEEE Geoscience and Remote Sensing Magazine" (10.28), followed by the "IEEE Internet of Things Journal" (9.51) and "International Journal of Information Management" (8.21) in all categories. Furthermore, the grouping of high impact factor and documents quantity of journals are also used to reveals the importance in the research area, such as by "IEEE Geoscience and Remote Sensing Magazine" (10.28, 2) in the humanistic category, "IEEE Internet of Things Journal" (9.51,3) in the technological category, "International Journal of Information Management" (8.21,8) in the geophysical category, "International Journal of Information Management" (8.21,9) in the hydro-meteorological category, and "Transportation Research Part C: Emerging Technologies" (7.02,2) in the biological category.

## 5.4 Influential institutions

In this section, prominent institutions are identified for measuring the impact of research in that organization. Table 5 depicts the most cited institutions of various categories of disaster management with their document frequency (n), total citation counts (TC), and citation

Category	Name of journal	п	n (%)	TC	TC/n	IF
Hydro-meteorological	European Journal of Operational Research	17	1.44	1595	93.82	4.21
Tryuro-meteorological	Natural Hazards	16	1.36	845	52.81	2.42
	International Journal of Geographical Informa- tion Science	14	1.19	585	41.79	3.73
	Transportation Research Part C: Emerging Technologies	9	0.76	445	49.44	6.08
	International Journal of Information Manage- ment	9	0.76	334	37.11	8.21
	Information Systems Frontiers	7	0.59	268	38.29	3.71
Geophysical	European Journal of Operational Research	16	1.42	1567	97.94	4.21
	Natural Hazards	15	1.33	956	63.73	2.42
	Computers and Geosciences	11	0.97	340	30.91	2.99
	International Journal of Information Manage- ment	8	0.71	333	41.63	8.21
	Transportation Research Part C: Emerging Technologies	6	0.53	315	52.50	6.08
	Computer-Aided Civil and Infrastructure Engineering	12	1.06	171	14.25	7.02
Biological	European Journal of Operational Research	4	4.82	169	42.25	4.21
Biological	Natural Hazards	4	4.82	146	36.50	2.42
	Computer-Aided Civil and Infrastructure Engineering	2	2.41	59	29.50	7.02
	IEEE Access	2	2.41	19	9.50	3.75
	Journal of Network and Computer Applications	2	2.41	19	9.50	5.57
	Computer Communications	2	2.41	6	3.00	2.82
Technological	European Journal of Operational Research	6	1.43	1194	199.00	4.21
	Transportation Research Part C: Emerging Technologies	9	2.14	381	42.33	6.08
	International Journal of Geographical Informa- tion Science	9	2.14	208	23.11	3.73
	Computer-Aided Civil and Infrastructure Engineering	6	1.43	145	24.17	7.02
	Natural Hazards	8	1.90	141	17.63	2.42
	IEEE Internet of Things Journal	3	0.71	43	14.33	9.51
Humanistic	European Journal of Operational Research	2	2.63	882	441.00	4.21
	Natural Hazards	2	2.63	165	82.50	2.42
	Transportation Research Part C: Emerging Technologies	2	2.63	39	19.50	6.08
	IEEE Access	2	2.63	33	16.50	3.75
	IEEE Geoscience and Remote Sensing Maga- zine	2	2.63	15	7.50	10.28
	Computer-Aided Civil and Infrastructure Engineering	2	2.63	10	5.00	7.02

 Table 4
 Influential journals in each category of ICT-assisted disaster management literature

counts /publication (TC/n). The analysis identified that 50% of top cited organizations in the list belong to the USA (10), followed by India (4). University of Richmond of the USA has received the maximum citations of 856 in the humanistic category, followed by Georgia Institute of Technology of the USA (277) in the geophysical category, and the Delft University of Technology of The Netherlands (253) in the hydro-meteorological category. It is observed that Florida International University, USA, and Purdue University, USA, have produced the highest publications. Moreover, the Georgia Institute of Technology of the USA (138.5), followed by the Delft University of Technology of the USA (126.5), has received the maximum average citation counts/publications. However, it is analyzed that the top cited institution's research work in the biological category of disaster management is exceptionally less that depicts the scope in the disaster management domain for future research.

# 6 Keyword co-occurrence analysis for technological trends

Keyword co-occurrence has an essential role in the scientometric analysis. Keywords depict the core representation of documents and key topics of research. In this paper, keyword co-occurrence analysis is used to identify research hot spots and frontiers in this domain.

Category	Name of Institution	Country	TC	п	TC/n
Hydro-meteorological	Delft University of Technology	The Netherlands	253	2	126.5
	Purdue University	USA	207	2	103.5
	Florida International University	USA	72	4	18
	King Khalid University	Saudi Arabia	60	2	30
Geophysical	Georgia Institute of Technology	USA	277	2	138.5
	Indraprastha Institute of Information Technol- ogy	India	252	2	126
	Purdue University	USA	120	4	30
	Institute for Informatics and Telematics	Italy	112	2	56
Biological	Arizona State University	USA	28	1	28
	Imperial College London	UK	13	2	6.5
	Heritage Institute of Technology	India	14	2	7
	Indian Institute of Engineering Science and Technology	India	14	2	7
Technological	Tehran University	Iran	188	2	94
	Joanneum Research	Austria	133	2	66.5
	Al-Mustansereya University	Iraq	108	2	54
	Swansea University	UK	108	2	54
Humanistic	University of Richmond	USA	856	1	856
	Florida International University	UK	129	1	129
	University of Tokyo	Japan	75	1	75
	Kent State University	USA	51	1	51

 Table 5
 Influential institutions in each category of ICT-assisted disaster management literature

The keyword co-occurrence network is created using CiteSpace to depict relationships among keywords in ICT-assisted disaster management literature from 2005 to 2020. The parameters in CiteSpace for co-occurrence analysis were set as: (1) time slicing: January 2005–August 2020, years per slice: 01, (2) type of node: keyword, (3) selection criteria: g-index (scale factor k = 10), (4) pruning: pathfinder, and (5) other parameters: default value. Figure 5 represents the keyword co-occurrence network of various keywords related to disaster management literature between 2005 and 2020. In a network, each node depicts a keyword, and node size depicts the occurrence of a keyword. The bigger the node, the higher the occurrence. However, trivial keywords such as disaster, disaster prevention, disaster management, and similar keywords are ignored during the visualization of the keyword co-occurrence network. After analyzing Fig. 5, it is identified that ICT-assisted disaster management research field is related to the research areas: information management, remote sensing, social networking (online), artificial intelligence, wireless sensor network, Internet of thing, big data, data mining, ad hoc network, classification, crowdsourcing, machine learning, deep learning, cloud computing, and sensor network.

Figure 6 depicts the timeline view of technological trends of ICT-assisted disaster management literature during the period 2005–2020. In the map's visualization, the title term and log-likelihood ratios (LLR) weighing algorithms are used to recognize cluster labels. LLR method identifies the cluster labels that depict the core topics of each cluster on the map. As shown in Fig. 6 and Table 6, the nine clusters were recognized with a modularity value (0.46) and a mean silhouette value (0.59). The clustering precision and clustering scale are presented by modularity and mean silhouette values, respectively. Table 6 depicts the summary of the nine clusters with attributes Cluster\_ID, Cluster\_size, Silhouette\_ value, Label(LLR), and Mean (citation year). As per the mean citation year in Fig. 6 and Table 6, each cluster in the map during the period of 2005–2020: (1) cluster 0 (Disasters management), cluster 4 (Emergency management), and cluster 7 (Orthogonal frequencydivision) are the clusters belong to the beginning stage of research literature that depicts the early research work in this domain, such as fuzzy logic, grid computing, image processing, information management, and wireless sensors. (2) Cluster 2 (Emergency action plan), cluster 5 (Emergency management system), cluster 6 (Wireless sensor network),




Fig. 5 Technological trends of ICT-assisted disaster management literature

Cluster_ID	Label (LLR)	Cluster_size	Silhouette_value	Mean (cite year)
0	Disasters management	73	0.709	2010
1	IoT environment	59	0.607	2014
2	Emergency action plan	58	0.663	2010
3	Learning technique	58	0.71	2014
4	Emergency management	55	0.797	2009
5	Emergency management system	54	0.658	2011
6	Wireless sensor network	43	0.846	2010
7	Orthogonal frequency division	40	0.693	2008
8	Remote sensing data	14	0.869	2010

Table 6 Summary of clusters

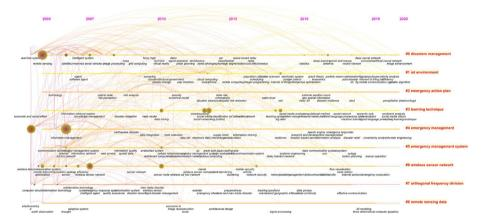


Fig. 6 Year-wise technological trends of ICT-assisted disaster management literature

and cluster 8 (Remote sensing data) with mean citation year 2010 and 2011 present the important research topics of this domain such as embedded systems, cellular communication, distributed computing, ad hoc wireless network, and sensor network. (3) The recent topics in this domain are recognized by cluster 1 (IoT environment) and cluster 3 (Learning technique) that are actively participating areas such as cloud computing, Internet of things, graph theory, data mining, crowdsourcing, learning system, and social media. Furthermore, there has been recent progress in various research areas, including deep neural network, sentimental analysis, cloud computing, IoT, 5G mobile communication, data analytics, and social networking.

## 7 Summary and conclusion

Disaster management research has experienced a paradigm change from reactive to ICTassisted proactive strategies worldwide that are at risk from different natural hazards and manmade disasters. Higher education can support educational and research contributions using ICT technologies to reduce the damage caused by disastrous events. In this study, scientometric analysis is presented for the ICT-assisted smart disaster management research literature from 2005 to 2020. This study utilizes the CiteSpace tool for the visualization of data set for better understanding. The study intends to address different bibliometric aspects: publication growth, citation trends, country collaboration, influential journals, influential institutions, and keyword co-occurrence for technological trends of different subcategories of disasters field. The research literature related to disaster management was downloaded from the Scopus database of the period from January 2005 to August 2020.

This study depicted that most research has been done in the earthquake, flood, and transport accident subcategories, and the least documents have been published in the biological category, which shows the extent of research in this area. The growth of publications in disaster management literature has increased in recent years. ICT technologies such as artificial intelligence, the Internet of things (IoT), cloud computing, data mining, and machine learning are identified as significant areas with a rapid transformation in the number of publications and citations. The analysis acknowledged that the subcategory of the earthquake, flood, and traffic accidents had received the highest citation counts among all the subcategories, which present the importance and impact of these research areas. The international collaborations depicted that most contributed countries belong to Europe, North America, and Asia. Collaboration analysis identifies India and the USA as the top contributors in this domain. The citation analysis of top cited journals presented the research impact of the "European Journal of Operational Research" and "Natural Hazards" in various subcategories of this research. The analysis also identified that the "IEEE Geoscience and Remote Sensing Magazine" and "IEEE Internet of Things Journal" have the highest impact factor in various subcategories. The top cited institutions' analysis depicted that most of the influential institutions belonged to the USA and India. Furthermore, it is analyzed that the top cited organization's research work in the biological category of disaster management research was significantly less. The highly cited articles are published in the reputed journals of different countries, and most of the articles are related to the area of artificial intelligence, Internet of things, wireless sensor networks, crowdsourcing, remote sensing, social network analysis, unmanned aerial vehicles (UAV), satellite, and social media.

The keyword co-occurrence analysis depicted the technologies and leading concept in the domain of ICT-assisted smart disaster management: It is identified that ICT-assisted smart disaster management research field is related to the research areas: information management, remote sensing, social networking (online), artificial intelligence, wireless sensor network, Internet of things, big data, data mining, ad hoc network, classification, crowdsourcing, machine learning, deep learning, cloud computing, and sensor network. Furthermore, the co-occurrence analysis depicted the year-wise technological trends and identified cloud computing, the Internet of things, graph theory, data mining, crowdsourcing, learning system, and social media. Furthermore, there has been recent progress in various research areas, including deep neural network, sentimental analysis, cloud computing, IoT, 5G mobile communication, data analytics, and social networking as the current technological trends in the ICT-assisted smart disaster management. Therefore, this scientometric study provides a fundamental structure for researchers to identify the resource and knowledge in the disaster management field. The research areas related to disaster management have increased enormous importance with the period and are shifting in new trends by fusion with the most recent ICT technologies.

The outcomes of this study help for future research and facilitate administrators, the scientific community, industrialists, and policymakers to make well-informed decisions in this domain. From the perspective of future work, this study can explore the various research topics and facilitates researchers to design a framework related to disaster management using the latest technologies of ICT, such as IoT, fog computing, and cloud computing.

# References

- Abbasi AA, Younis M (2007) A survey on clustering algorithms for wireless sensor networks. Comput Commun 30(14):2826–2841. https://doi.org/10.1016/j.comcom.2007.05.024
- Altay N, Green WG (2006) Or/ms research in disaster operations management. Eur J Oper Res 175(1):475– 493. https://doi.org/10.1016/j.ejor.2005.05.016
- Barnes B, Dunn S, Wilkinson S (2019) Natural hazards, disaster management and simulation: a bibliometric analysis of keyword searches. Nat Hazards 97:813–840. https://doi.org/10.1007/s11069-019-03677-2
- Bharosa N, Lee J, Janssen M (2010) Challenges and obstacles in sharing and coordinating information during multi-agency disaster response: propositions from field exercises. Inf Syst Front 12:49–65. https:// doi.org/10.1007/s10796-009-9174-z
- Biljecki F (2016) A scientometric analysis of selected giscience journals. Int J Geogr Inf Sci 30(7):1302– 1335. https://doi.org/10.1080/13658816.2015.1130831
- Boulos MNK, Resch B, Crowley DN, Breslin JG, Sohn G, Burtner R, Pike WA, Jezierski E, Chuang KYS (2011) Crowdsourcing, citizen sensing and sensor web technologies for public and environmental health surveillance and crisis management: trends, ogc standards and application examples. Int J Health Geogr. https://doi.org/10.1186/1476-072X-10-67
- Brewer E, Demmer M, Du B, Ho M, Kam M, Nedevschi S, Pal J, Patra R, Surana S, Fall K (2005) The case for technology in developing regions. Computer 38(6):25–38. https://doi.org/10.1109/MC.2005.204
- Chen C (2017) Science mapping: a systematic review of the literature. J Data Inf Sci 2(2):1–40. https://doi. org/10.1515/jdis-2017-0006
- Chen C (2019) http://cluster.cis.drexel.edu/~cchen/citespace/. Accessed 14 Oct 2020
- Chen Y, Wu C (2017) The hot spot transformation in the research evolution of maker. Scientometrics 113:1307–1324. https://doi.org/10.1007/s11192-017-2542-4
- Cobo M, Lopez-Herrera AG, Herrera-Viedma E, Herrera F (2012) Scimat: a new science mapping analysis software tool. J Am Soc Inform Sci Technol 63:1609–1630. https://doi.org/10.1002/asi.22688
- de Albuquerque JP, Herfort B, Brenning A, Zipf A (2015) A geographic approach for combining social media and authoritative data towards identifying useful information for disaster management. Int J Geogr Inf Sci 29(4):667–689. https://doi.org/10.1080/13658816.2014.996567
- Debarati GS, Hoyois P, Below R (2016) Annual disaster statistical review 2015 the numbers and trends. Tech. rep., Centre for Research on the Epidemiology of Disasters (CRED). https://www.cred.be/sites/ default/files/ADSR\_2015.pdf
- Du L, Feng Y, Tang LY, Kang W, Lu W (2020) Networks in disaster emergency management: a systematic review. Nat Hazards 103:1–27. https://doi.org/10.1007/s11069-020-04009-5
- Erdelj M, Natalizio E, Chowdhury KR, Akyildiz IF (2017) Help from the sky: leveraging UAVs for disaster management. IEEE Pervasive Comput 16(1):24–32. https://doi.org/10.1109/MPRV.2017.11
- Galetsi P, Katsaliaki K (2019) A review of the literature on big data analytics in healthcare. J Oper Res Soc. https://doi.org/10.1080/01605682.2019.1630328
- Groger G, Plumer L (2012) Citygml- interoperable semantic 3D city models. ISPRS J Photogramm Remote Sens 71:12–33. https://doi.org/10.1016/j.isprsjprs.2012.04.004
- Grothmann T, Reusswig F (2006) People at risk of flooding: Why some residents take precautionary action while others do not. Nat Hazards 38:101–120. https://doi.org/10.1007/s11069-005-8604-6
- Guha-Sapir D, Vos F, Below R, Ponserre S (2012) Annual disaster statistical review 2011: the numbers and trends. Tech. rep., The centre for research on the epidemiology of disasters. www.preventionweb.net/ files/27782\_adsr2011.pdf
- Gupta A, Lamba H, Kumaraguru P, Joshi A (2013) Faking sandy: characterizing and identifying fake images on twitter during hurricane sandy. In: Proceedings of the 22nd international conference on World Wide Web, association for computing machinery, New York, NY, USA, WWW '13 Companion, pp 729–736. https://doi.org/10.1145/2487788.2488033
- Han W, Yang Z, Di L, Mueller R (2012) Cropscape: a web service based application for exploring and disseminating us conterminous geospatial cropland data products for decision support. Comput Electron Agric 84:111–123. https://doi.org/10.1016/j.compag.2012.03.005
- Heilig L, VoAY S (2014) A scientometric analysis of cloud computing literature. IEEE Trans Cloud Comput 2(3):266–278. https://doi.org/10.1109/TCC.2014.2321168

- Huang L, Chen K, Zhou M (2020) Climate change and carbon sink: a bibliometric analysis. Environ Sci Pollut Res 27:8740–8758. https://doi.org/10.1007/s11356-019-07489-6
- Jacomy M, Venturini T, Heymann S, Bastian M (2014) Forceatlas2, a continuous graph layout algorithm for handy network visualization designed for the Gephi software. PLoS ONE 9(6):1–12. https://doi. org/10.1371/journal.pone.0098679
- Kamruzzaman M, Sarkar NI, Gutierrez J, Ray SK (2017) A study of iot-based post-disaster management. In: 2017 international conference on information networking (ICOIN), pp 406–410. https:// doi.org/10.1109/ICOIN.2017.7899468
- Kaur A, Sood SK (2019) Analytical mapping of research on disaster management, types and role of ICT during 2011–2018. Environ Hazards 18(3):266–285. https://doi.org/10.1080/17477891.2019.15674 57
- Kaur A, Sood SK (2020) Ten years of disaster management and use of ICT: a scientometric analysis. Earth Sci Inf 13:1–27. https://doi.org/10.1007/s12145-019-00408-w
- Kim J, Hastak M (2018) Social network analysis: characteristics of online social networks after a disaster. Int J Inf Manag 38(1):86–96. https://doi.org/10.1016/j.ijinfomgt.2017.08.003
- King D (2007) Organisations in disaster. Nat Hazards 40:657–665. https://doi.org/10.1007/s1106 9-006-9016-y
- Manoj B, Baker AH (2007) Communication challenges in emergency response. Commun ACM 50(3):51–53. https://doi.org/10.1145/1226736.1226765
- Maza I, Caballero F, Capitan J, de Dios JRM, Ollero A (2011) Experimental results in multi-UAV coordination for disaster management and civil security applications. J Intell Robot Syst 61:563–585. https://doi.org/10.1007/s10846-010-9497-5
- Moreira A, Krieger G, Hajnsek I, Papathanassiou K, Younis M, Lopez-Dekker P, Huber S, Villano M, Pardini M, Eineder M, Zan FD, Parizzi A (2015) Tandem-1: a highly innovative bistatic SAR mission for global observation of dynamic processes on the earth's surface. IEEE Geosci Remote Sens Mag 3(2):8–23. https://doi.org/10.1109/MGRS.2015.2437353
- Murray-Tuite P, Wolshon B (2013) Evacuation transportation modeling: an overview of research, development, and practice. Transp Res Part C Emerging Technol 27:25–45. https://doi.org/10.1016/j. trc.2012.11.005 ((selected papers from the Seventh Triennial Symposium on Transportation Analysis (TRISTAN VII)))
- Noyan N (2012) Risk-averse two-stage stochastic programming with an application to disaster management. Comput Oper Res 39(3):541–559. https://doi.org/10.1016/j.cor.2011.03.017
- Saadatseresht M, Mansourian A, Taleai M (2009) Evacuation planning using multiobjective evolutionary optimization approach. Eur J Oper Res 198(1):305–314. https://doi.org/10.1016/j.ejor.2008.07.032
- Sahil Sood SK (2020) Bibliometric monitoring of research performance in ICT-based disaster management literature. Qual Quant. https://doi.org/10.1007/s11135-020-00991-x
- Senaratne H, Mobasheri A, Ali AL, Capineri C, Haklay MM (2017) A review of volunteered geographic information quality assessment methods. Int J Geogr Inf Sci 31(1):139–167. https://doi. org/10.1080/13658816.2016.1189556
- Shan S, Zhao F, Wei Y, Liu M (2019) Disaster management 2.0: a real-time disaster damage assessment model based on mobile social media data-a case study of Weibo (Chinese twitter). Saf Sci 115:393–413. https://doi.org/10.1016/j.ssci.2019.02.029
- Sinha A, Kumar P, Rana NP, Islam R, Dwivedi YK (2019) Impact of internet of things (iot) in disaster management: a task-technology fit perspective. Ann Oper Res 283:759–794. https://doi. org/10.1007/s10479-017-2658-1
- Song J, Zhang H, Dong W (2016) A review of emerging trends in global PPP research: analysis and visualization. Scientometrics 107:1111–1147. https://doi.org/10.1007/s11192-016-1918-1
- Thayaparan M, Malalgoda C, Keraminiyage K, Amaratunga D (2014) Disaster management education through higher education—industry collaboration in the built environment. Procedia Econ Finance 18:651–658. https://doi.org/10.1016/S2212-5671(14)00987-3 (4th International Conference on Building Resilience, Incorporating the 3rd Annual Conference of the ANDROID Disaster Resilience Network, 8th - 11th September 2014, Salford Quays, United Kingdom)
- Tralli DM, Blom RG, Zlotnicki V, Donnellan A, Evans DL (2005) Satellite remote sensing of earthquake, volcano, flood, landslide and coastal inundation hazards. ISPRS J Photogramm Remote Sens 59(4):185–198. https://doi.org/10.1016/j.isprsjprs.2005.02.002 ((remote sensing and geospatial information for natural hazards characterization))
- van Eck NJ, Waltman L (2010) Software survey: Vosviewer, a computer program for bibliometric mapping. Scientometrics 84:523–538. https://doi.org/10.1007/s11192-009-0146-3
- van Eck NJ, Waltman L (2014) Visualizing bibliometric networks. Springer, Cham, pp 285–320. https:// doi.org/10.1007/978-3-319-10377-8\_13

- Verrucci E, Perez-Fuentes G, Rossetto T, Bisby L, Haklay M, Rush D, Rickles P, Fagg G, Joffe H (2016) Digital engagement methods for earthquake and fire preparedness: a review. Nat Hazards 83:1583– 1604. https://doi.org/10.1007/s11069-016-2378-x
- Xu Z, Yu D (2019) A bibliometrics analysis on big data research (2009–2018). J Data Inform Manag 1:3– 15. https://doi.org/10.1007/s42488-019-00001-2

Publisher's Note Springer Nature remains neutral with regard to jurisdictional claims in published maps and institutional affiliations.