

From GPS and virtual globes to spatial computing - 2020

Shashi Shekhar¹ \cdot Steven Feiner² \cdot Walid G. Aref³

Received: 1 September 2015 / Revised: 9 September 2015 / Accepted: 10 September 2015 / Published online: 1 October 2015 © Springer Science+Business Media New York 2015

Abstract Spatial computing is a set of ideas, solutions, tools, technologies, and systems that transform our lives with a new prospect of understanding, navigating, visualizing and using locations. In this community whitepaper, we present a perspective on the changing world of spatial computing, research challenges and opportunities and geoprivacy issues for spatial computing. First, this paper provides an overview of the changing world of spatial computing. Next, promising technologies that resulted from the integration of spatial computing in the everyday lives of people is discussed. This integration results with promising technologies, research challenges and opportunities and geoprivacy issues that must be addressed to achieve the potential of spatial computing.

Keywords Spatial computing \cdot GPS \cdot Navigation \cdot Google Maps \cdot Spatio-temporal \cdot Future directions \cdot Trends

1 Introduction

From virtual globes [8] (e.g., Google Maps) to global positioning system, spatial computing has transformed society via pervasive services (e.g., Uber and other location-based

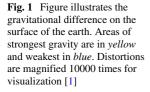
 Shashi Shekhar shekhar@cs.umn.edu
 Steven Feiner feiner@cs.columbia.edu
 Walid G. Aref aref@cs.purdue.edu


- ¹ University of Minnesota, Minneapolis, MN 55455, USA
- ² Columbia University, 116th St & Broadway, New York, NY 10027, USA
- ³ Purdue University, 610 Purdue Mall, West Lafayette, IN 47907, USA

services), ubiquitous systems (e.g., geographical information system, spatial database management system), and pioneering scientific methods (e.g., spatial statistics). These tools are just the tip of the iceberg. In the coming decade, spatial computing researchers will be working to develop a compelling array of new geo-related capabilities. For example, where GPS route finding today is based on shortest travel time or travel distance, companies are now experimenting with eco-routing, finding routes that reduce fuel consumption [43]. For example, United Parcel Service (UPS) uses a smart routing service that avoids left turns and reduces the fuel consumption of its vehicles caused by idle waits for left turns [89]. Such savings can be multiplied many times over when eco-routing services become available for consumers and other fleet owners (e.g., public transportation) [59]. New geo-related capabilities will also change how we use the Internet. Currently, users access information based on keywords and references, but a large portion of information has an inherent spatial component. Storing and referencing data by location may allow for more intuitive searching and knowledge discovery. It would then be possible to draw correlations and find new information based on relative locations, rather than keywords [54]. The incorporation of location information for Internet users, documents, and servers will allow a flourishing of services designed around enhanced usability, security and trust. Moreover, the data collection is facilitated thanks to the breakthrough on sensor technology. Now, using the rich geospatial data collected from these sensors, we can analyze, model, and visualize Earth as a complex entity. For example, Fig. 1 illustrates how the Earth would be affected by gravity changes on its surface that was impossible to visualize previously. Clearly, spatial computing is crucial for understanding Earth as a complex system and its physics, biology and sociology.

The expected economic benefits of these and other spatial computing technologies are significant. According to a recent McKinsey report, location-based services will provide a significant portion of the estimated 150,000 new deep-analytical jobs and 1.5 million data-savvy manager and analyst positions are needed for the upcoming push by companies into big-data analysis [59]. Along with that, a potential consumer surplus of "\$600 billion annually" is possible through the use of personal location data [59].

While such opportunities are undoubtedly exciting, they also raise a host of new challenges for spatial computing that will need to be addressed with creativity, dedication, and financial resolve. This paper presents a perspective on spatial computing based on the discussions at the 2012 Computing Community Consortium (CCC) visioning workshop. A





staggering number of ideas came out of these discussions. We initially synthesized them for a broader audience in [84]. This version refines our synthesis further. Although we explain several aspect of recent advances and application of spatial computing, readers interested in more detailed exploration of spatial computing are encouraged to consult textbooks [16, 23, 24, 80, 83], monographs [78, 81] and encyclopedias [51, 85]. The rest of this paper is organized as follows:

Section 2 reviews the recent changes in spatial computing, Section 3 presents research opportunities and challenges for spatial computing to be addressed and Section 4 reviews the geo-privacy policy issues. Finally, Section 5 presents final considerations for spatial computing. In addition, Appendix A presents emerging applications for different sections of community, Appendix B shows several spatial computer science questions that are worth brainstorming and finally Appendix C gives examples of platform trends for spatial computing.

2 The changing world of spatial computing

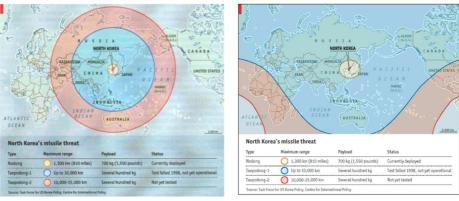
Traditionally, map creation was a cumbersome job that was not only costly and but also time consuming. Moreover, not only map creation but also using those maps and Geographic Information System (GIS) technologies required a sophisticated training that could be afforded only by government agencies (i.e. Department of Defense) or big companies (i.e. Oil Exploration Companies). Such organizations depended on highly specialized software such as ArcGIS and Oracle Spatial Databases for editing or analyzing geographic information and their expectations did not extend much beyond the distribution of paper maps and their electronic counterparts.

By the recent changes and technological advances in spatial computing, now the roles of people changed dramatically as outlined in Table 1. Today, "everyone" is a mapmaker and every phenomenon is observable, "everyone" uses location-based services, and every platform is location-aware.

However, due to the extreme success and widespread use of spatial computing, two issues arose: (a) people's expectations starts to overwhelm the advances [63] and (b) People start

Late 20th Century	21st Century and Beyond
Only sophisticated groups (e.g., Department of	Everyone is a mapmaker and every
Defense, oil exploration) used GIS technologies	phenomenon is observable
Maps were produced by a few highly trained	Everyone uses location-based services
people in government agencies and surveying	
companies	
Only specialized software (e.g., ArcGIS,	Every platform is becoming location aware
Oracle SQL) could edit or analyze geographic	
information	
User expectations were modest (e.g., assist in	Rising expectations due to vast potential and risks
producing and distributing paper maps and	
their electronic counterparts)	

Table 1	Cultural	shift ir	ı spatial	computing
---------	----------	----------	-----------	-----------



(a) Flat Earth

(b) Spherical Earth

Fig. 2 Figure shows the mistake a 2003 Economist article made which underestimates the range of North Korean missiles. In **a** Earth is assumed as flat which caused the underestimation, whereas in **b** the correct range is shown [29]. (Best in color)

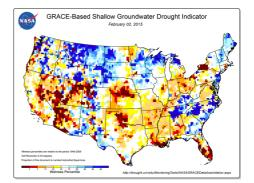
to get more concerned about their privacy. We describe these challenges in more detail as follows.

2.1 Everyone is a mapmaker and every phenomenon is observable

The fact that users with cell phones and access to the Internet now number in the billions is a new reality of the 21st century. Increasingly, the sources of geo-data are smartphone users who are untrained in GIS technology [36] (e.g., Mercator projection, World Geodetic System, etc) as well as hobbyists acting as volunteer geographic information (VGI) providers. Data quality is often uncertain since the sources are generally untrained in making and verifying specific measurements and may unwittingly contribute erroneous information. Figure 2 is a well known example of erroneous distance information computed on a planar map using circular distance, an easy mistake without the help of GIS supporting spherical measurements.

In addition, more phenomena are also becoming observable in the sense that sensors are getting richer for 3D mapping (e.g., LiDAR, ground-penetrating radar) and broader spectra

Fig. 3 Figure shows the levels of underground water in 2013 compared with the past. Red color indicates significant deficiency [NASA]



at finer resolutions are being captured. This makes it possible to observe more phenomena at higher levels of precision. For example, Fig. 3 shows the visualization of ground water levels over time that were measured by ground water sensors and remote sensing imagery. However, richer and more precise sensor data presents new challenges due to increased data volume, velocity and variety which are exceeding the capacity of current spatial computing technologies.

2.2 Everyone uses location-based services

The proliferation of web-based technologies, cell-phones, consumer GPS-devices, and location-based social media has facilitated the widespread use of location-based services [81]. Internet services such as Google Earth and OpenStreetMap have brought GIS to the masses (e.g., Google Earth has received over a billion downloads [14]). Services such as Enhanced-911 (E-911) and navigation applications are consumed by billions of individuals. Facebook check-in and other location-based social media are also used by over a billion people around the world.

2.3 Every platform is becoming location aware

Spatial computing and cell-phones continue to influence each other due to the increasing need by individuals to know their spatial context, use navigation applications, etc. Recently, smart phone sales have eclipsed those of personal computers [21]. As a result, computing platforms are being increasingly shaped by cell-phones, and thus by spatial computing. This new reality will require reimagining the various layers of the computing stack. Support for geospatial notions within the general computing eco-system has been rich at the application level (e.g., hundreds of projections are supported by ArcGIS). However, more support will be needed at lower layers (e.g., operating system, runtime system) for next-generation spatial computing. Support for geospatial notions will be needed for compilers and computer network security. The possibility exists that GPS circuits will be needed on-chip and that geodetic and Internet infrastructure will be linked.

2.4 Expectations are rising and so are the risks

Recently, spatial computing has become one of the main components of people's social needs. People use spatial computing in every day of their life such as location-based services, route suggestion and navigation, and virtual globes. The vast variety of spatial computing applications and their convenience gained people's trust as well as increased their expectations. However, spatial computing also raised serious concerns over geo-privacy. These concerns must be addressed to avoid skepticism among people, reduce public's discomfort of location aware services and make economic entities less liable over geo-privacy issues. Sustainable geo-privacy policy must emerge from civil society. The needs of policy stakeholders must be balanced to ensure public safety as well as economic prosperity. Conversation starters centering on special cases such as emergencies are needed to initiate the extremely challenging but necessary geo-privacy policy discussion.

These profound changes will define the frontiers of future spatial computing research. Today, the field abounds with exciting opportunities at every turn but the stakes have been raised. If spatial computing is to achieve its full transformative potential, it will need to both

4			

20th Century		21st Century	
Spatial Computing Science	Fusion (few snapshots from few sensors, Bayesian approaches, authoritative sources)	Synergetics (long time-series of maps from growing set of sensors and VGI - Spatial-Temporal (ST) Prediction - Manipulating qualitative ST Data - Multiple projections of past and future - Spatial and ST computing standards	Cross-Cutting issues - Understanding Geo-Privacy - Ubiquitous Computing - Persistent Sensing and Monitoring - Trustworthy Trans- portation Systems
Spatial Computing Systems	Few Platforms (e.g. PC, SQL, custom)	 All Platforms from Sensors to Clouds Spatial Computing Infrastructure Augmented Reality Collection, Fusion and Curation of Sensing Data Computational Issues for Spatial Big Data 	
Spatial Computing Services	Services for GIS-trained few	Services for Everyone: Spatial Cognition First - Spatial Cognitive Assistance - Spatial Computing for Human-Human Interaction/Collaboration - Context-Aware Spatial Computing - Spatial Abilities	

 Table 2
 Spatial computing opportunities

expand and deepen its research horizons even further. The rest of this document summarizes the promising technologies followed by the research opportunities and challenges that lie ahead.

3 Research opportunities and challenges

Spatial computing's success to date has created significant new research opportunities in four broad areas: science, systems, services and crosscutting as detailed in Table 2. First, overcoming the challenges of everyone being a mapmaker and every phenomenon being observable will require Spatial Computing science to move from fusion of data from a few trusted sources to synergizing data across numerous volunteers. Second, facilitated use of location-based services will be needed to make these services available for everyone as opposed to only the GIS-trained few. Third, surmounting the challenge of equipping every platform to be location-aware will move spatial computing from a few platforms (e.g., PCs) to all platforms (e.g., sensors, clouds). Other opportunities due to rising expectations are crosscutting a number of interdisciplinary fields such as navigating the human body. The profound changes outlined above have opened exciting new frontiers in spatial computing:

3.1 Spatial computing sciences: from fusion to synergetics

Historically, spatial computing science dealt with geographic data from highly trained GIS professionals in authoritative organizations with data quality assurance processes. Today, an ever-increasing volume of geographic data namely volunteered geographic information (VGI) is coming from average citizens via check-ins, tweets, geo-tags, geo-reports from Ushahidi [72], and donated GPS tracks. Due to the nature of VGI data, there are several issues that should be addressed, such as the quality of the collected data, preventing spatial data fraud, etc. Such data requires transformation of traditional data fusion ideas into a broader paradigm of data synergetics, thereby raising many new issues. For example, we need to be able to manipulate qualitative spatio-temporal data in order to reason about and integrate the qualitative spatial and temporal information that may be gleaned from VGI (e.g., geo-tags, geo-reports, etc.). Spatio-temporal prediction may assist in inferring the described location of a tweet from its content. Additionally, since contending narratives in VGI data may lead to alternative maps of a common area from different perspectives, handling multiple competing spatial descriptions from the past and future is essential. Furthermore, spatial and spatio-temporal computing standards are needed to more effectively utilize VGI such as geo-tags with known geographical locations via history-aware gazetteers.

3.1.1 Qualitative volunteered data and next generation sensor measurement

Qualitative volunteered data and next-generation sensors provide tremendous potential in spatial computing [33]. Much volunteered geographic data today is qualitative, i.e., nonmetric, linguistic, topological, contextual, descriptive, cultural, crowd-sourced. Integrating qualitative spatial and temporal information from geo-tags, tweets regarding places, and other VGI into existing data collections will allow us to automate the organization and manipulation of a range of data currently unavailable for use with traditional data [8, 68]. It will make it possible to reason about the relevant and salient features of large, complex data sets. For example, it will allow us to develop and evaluate potential scenarios for humanitarian crises or to perform a post mortem analysis of a natural disaster (e.g., Haiti earthquake [70]). New challenges emerge such as: How does one manage hybrid quantitative and qualitative spatio-temporal data? How should one interpret statements such as "he crossed the street", "crossed the room", or "crossed the ocean"? How do we merge existing work on spatial relationships with natural language? How do we develop computationally efficient methods of spatial reasoning with hybrid quantitative/qualitative, discrete/continuous descriptions? How do we deal with the mismatch between qualitative spatio-temporal data and its relationship to the continuous nature of space and time?

Next-generation sensors are becoming richer for 3D mapping (e.g., LiDAR (Light Detection And Ranging) and ground penetrating radar) and our ability to capture broader spectra at finer resolutions is improving. Next-generation sensors exist on many platforms such as UAVs (Unmanned Arieal Vehicle) and cellphones that number in the billions. However, spatial heterogeneity is a key challenge. Retrofitting every sensor (e.g., every traffic camera) with specialized equipment such as heated enclosures depending on its spatial location (e.g., Minnesota during the winter) may not be economically feasible. Thus, new ways of determining which parts of the spectrum are most robust to fog, rain, and hail must be investigated. Furthermore questions such as: "what energy sources (e.g., solar, vibration, heat, etc.) are most efficient across various geographies, sensors, and climates of interest?", must be addressed.

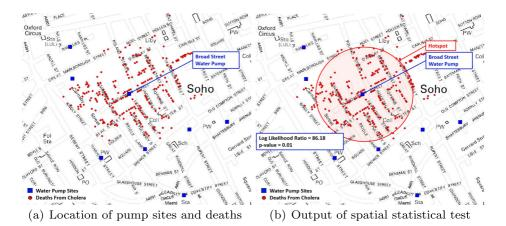


Fig. 4 Figure portrays a significant hotspot analysis using the deaths' locations and water pump sites of the infamous London cholera epidemic in 1854 [86]. (Best in color)

3.1.2 Spatio-temporal prediction

Geospatial information can also be helpful when making spatio-temporal predictions about a broad range of phenomena such as the next location of a car, the risk of forthcoming famine or cholera, a criminal's potential residence [27] or the future path of a hurricane. For example, in Fig. 4 disease cases from the 1854 London cholera outbreak were used to identify the outbreak hotspot around the Broad Street water pump which is the potential cause of the outbreak using spatial scan statistics. Models may also predict the location of probable tumor growth in a human body or the spread of cracks in silicon wafers, aircraft wings, and highway bridges. Such predictions would challenge the best of machine learning and reasoning algorithms, including leveraging geospatial time series data. We see rich problems in this realm. Many current statistical techniques assume independence between observations and stationarity of phenomena. However, spatio-temporal data often violate these common assumptions. Novel techniques accounting for spatial autocorrelation (the degree of dependency among observations in a geographic space), domain-specific models, and non-stationarity may enable more accurate predictions.

For spatio-temporal prediction to be used effectively, several questions should be addressed: How to use traditional machine learning techniques and address the challenges specific to spatio-temporal data (autocorrelation, spatial uncertainty [64, 75], heterogeneity etc.)? How can we handle the data imperfections that occurred due to losses? When modifying traditional machine learning techniques to be used with spatio-temporal data, how can we achieve computational efficiency? How can we keep privacy when mining spatio-temporal data?

3.1.3 Synthesizing multiple viewpoints of past, present and future

Given the wide variety of data sources, it is not easy to synergize data, fusing various types of spatial data, synthesize new information from the available data, and conflate or combine related sources of spatial data. Automating map comparisons to identify differences across competing perspectives will enable data analytics on multi-source spatial data. For example, comparing and visualizing the various geo-political claims on the South China Sea requires extensive analysis of past and present claims by a number of legal entities. On the surface this synergetics problem may appear to be traditional data integration but the problem has more structure in the context of spatio-temporal data, which may allow a larger degree of automation and computational efficiency. The domain semantics offer constraints such as a common, finite, and continuous embedding space (e.g., the surface of the Earth), thus allowing for interpolation and autocorrelation. Equally important is the challenge of how to semantically annotate data and define metadata in a way that ensures its meaning will be reconstructible by future generations [82].

In order to support all of these tasks, it will first be necessary to develop representations that capture both the data and any associated metadata about multiple views of past, present, and future. So how can we keep the accuracy and provenance without comprising semantics of data? Which techniques are needed to integrate data from various sources and not lose its metadata and semantics? How can we produce new sources that can be accurately described. The integration and analysis techniques must also deal with the various modalities and resolutions of the data sources.

3.1.4 Spatial and spatio-temporal computing standards

Spatial data can be used more effectively if events, objects, and names can be easily associated with known geographical locations. These locations can be countries, states, cities, or well known named places. In this context, there are two main challenges: how to associate an event to a known location using some kind of text and location matching algorithm, and once a match is made in two different systems, how to identify if they both map to the same location. The first problem is well known and several commercial solutions exist to solve this problem. The second problem is relatively new and requires support from the standards bodies. For example, a document might have a reference to Bombay and a geo-extraction tool can identify that the document is referring to the business capital of India. Once this association is made, the tool might tag the document with the text Bombay, India? (before 1996). Another tool looking at the same document might tag it with the text Mumbai, India? (since 1996). When this sort of information is exchanged, further processing is required to reconcile the fact that both documents refer to the same location.

Which sub-areas of spatial computing are ripe for standardization i.e., where is consensus emerging on a set of common concepts, representations, data-types, operations, algebras, etc.? Which spatial computing sub-areas have the greatest standardization needs from a societal perspective (e.g., emergency responders)? How may consensus be reached in areas of greatest societal need?

3.2 Spatial computing systems: from sensors to clouds

Earlier, spatial computing was only used by a highly trained group of people who could afford and needed specialized hardware and software platforms (ESRI Arc, Oracle Spatial, etc.). Today, from enterprise level computers to wearable devices, spatial computing is used by almost all computing platforms due to the advances on computing technologies and abundant GPS enabled devices. Since spatial computing is used more diversely across platforms, new spatial computing platforms are needed. These platforms not only should support spatial computing at lower layers of the computing stack to allow uninterrupted operation over devices with less hardware capabilities (i.e. IoT, embedded and wearable devices) but also should allow interoperability across different hardware platforms. New augmented reality technologies with better accuracy and scalability are needed to use with wearable displays (i.e. Google eyeglasses [95]) and mobile devices. Spatial computing systems needs to be adapted to allow real time centimeter scale remote sensing [16, 32, 66, 97] via UAVs and Satellite Imagery to be for applications of emergency, precision agriculture [4, 9] and food, energy and water management. Moreover, spatial big data will provide new opportunities of cloud computing and will address the current limitations of traditional spatial computing that is inadequate for the current size, variety and velocity of the spatial big data.

3.2.1 Spatial computing infrastructure

Internet infrastructure consists of hardware and software systems essential to Internet operation. Location is fast becoming an essential part of Internet services, with HTML 5 providing native support for locating browsers. "Check-in" and other location-based services are becoming increasingly popular in social networks such as Facebook and FourSquare. Geo-location services (e.g., Quova, IP2Location) are increasingly popular for jurisdiction regulation compliance, geo-fencing for digital rights management, fraud-detection, etc. Current localization techniques on the Internet rely on distance-bounding protocols using networks of transmitter, receivers, computers, cameras, power meters, etc. Spatial computing infrastructure can be expanded throughout the computing stack (e.g., OS, Network, Logical, Physical) to enable routers, servers, even TVs, to locate themselves in the world and provide location-based services (e.g., evacuation [53] targeting to TVs based on location).

Next-generation infrastructure will enable higher resolution applications, scalability and reliability, and new representation and analysis on more complex domains. Which spatial primitives must be implemented in silicon chips for secure authentication of location (similar to encryption-on-chip)? Can we utilize graphical processing units (GPU) for spatial computations? How can upper-layer software (e.g., OS, GIS applications [60, 85]) take advantage of GPU support without specialized coding? Could we integrate the National Geodetic Survey (ground-based location broadcasts for GPS) with the Internet to more accurately use distance-bounding protocols for location estimation? What is the appropriate allocation of spatial data types [73] and operations across hardware, assembly language, OS kernel, run-time systems, network stack, database management systems, geographic information systems and application programs?

3.2.2 Augmented reality

Augmented reality gives information and alters the view about the real world using computer graphics that is spatially aligned with the space in real time. Augmented reality can give historic information about a place as well as numeric data about the world around the user. It already is used in a variety of places, such as heads-up displays in airplanes, and has become popular with smartphone applications. Augmented reality will play a crucial role in assisted medicine (e.g., clinical, surgical as well as diagnostic and therapeutic), training and simulation (e.g., medicine, military, engineering, teaching, etc.), in-situ architecture, engineering, and construction, civil/urban planning, assembly and maintenance (Fig. 5), in-situ contextualized learning, and intelligence amplification.

The new spatial computing research challenges in this space stem from the need for new algorithms as well as cooperation between users and the cloud for full 3D position and orientation pose estimation of people and devices and registration of physical and virtual things.



Fig. 5 Experimental Augmented Reality Assistance for an Aircraft Engine Assembly Task. Head tracked optical see-through head-worn display overlays graphics on the user's view of components to be assembled. View through the head worn display shows dynamic 3D arors and labels that provide assistance in spatially aligning components [48]. (Best in color)

In order to leverage the benefits of augmented reality, there are several spatial computing challenges that needs to addressed. These include new algorithms and user and cloud coordination techniques to align physical world with the virtual reality. The questions arise from the challenges can be listed as: What are natural interfaces leveraging all human senses (e.g., vision, hearing, touch, etc.) and controls (e.g., thumbs, fingers, hands, legs, eyes, head, and torso) to interact with augmented reality across different tasks? How can we capture human bodies with their full degrees of freedom and represent them in virtual space? Can we provide automated, accurate, and scalable retrieval/recognition for AR, presentation/visualization of augmented information, and user interfaces that are efficient, effective, and usable? What are the most natural wearable AR displays (e.g., watches, eyewear, cellphones) for different tasks (e.g., driving, walking, shopping [15])? How do we visualize and convey uncertainty about location, value, recency, and quality of spatio-temporal information? How can ubiquitous interactive room-scale scanning and tracking systems change the way in which we interact with computers and each other? How do we visualize alternative perspectives about a contested place from different stakeholders?

3.2.3 Collection, fusion, and curation of sensing data

Due to rapid improvements and cost reductions in sensor technology, the amount of sensor data available is exploding and much of this sensor data has a spatial component to it. In the past, datasets traditionally consisted of values along a single dimension (e.g., space or time). As we begin to collect detailed data along both dimensions, we need new techniques to collate and process this data (Fig. 6). Currently we are able to conduct economical, time persistent monitoring of a location by placing a sensor at that location. We also have the ability to do economical, space persistent monitoring by using a sensor to scan a location or space periodically. However, inexpensive, space-time persistent monitoring of a large area (e.g., country) over long durations (e.g., year, decade) remains an open problem despite recent advances such as wide-area motion imagery (WAMI). WAMI is an important technology which can provide pervasive infrastructure for realtime localization for things such as emergency response and health management, and

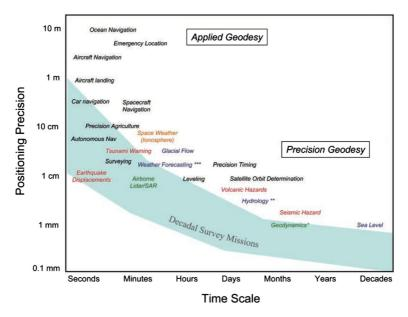


Fig. 6 This schematic plots the precision of current applications that use spatial positioning as a function of the required time interval. The most demanding applications at the shortest time intervals include GPS seismology and tsunami warning systems. At the longest time intervals, the most demanding applications include sea level change and geodynamics [61]. (Best in color)

real-time situation awareness for societal scale applications, such as water and energy distribution.

How do we create the infrastructure for the continuous and timely collection, fusion, and curation of all of this spatio-temporal data? How do we develop participatory sensing system architectures to support the multi- spectral and multi-modal data collection through both physical and virtual means; can we increase spatio- temporal resolution to achieve real-time decimeter scale localization? How do we exploit existing sensor networks for capturing and processing events?

3.2.4 Computational issues for spatial big data

Increasingly, location-aware datasets are of a volume, variety, and velocity that exceed the capability of spatial computing technologies. Spatial big data examples can be listed as GPS tracks collected using mobile devices, vehicle engine measurements, temporally detailed road maps, etc. Spatial Big Data poses an enormous set of challenges in terms of analytics, data processing, capacity, and validation. Specifically, new analytics and systems algorithms are needed that deal with partial data (as the data is distributed across data centers), and the ability to compute global models from partial (local) models is essential. Also needed are novel ways of validating global models computed from local models as well as processing streaming data before the data is refreshed (e.g., traffic, GPS).

Spatial Big Data (SBD) requires a next-generation computational infrastructure that minimizes data movement and performs in-situ analysis (before data hits secondary storage) and data summarization of the most frequently used, or intermediate results; it creates a plethora of new technology with transformative potential. Can SBD be used to remove traditional issues with spatial computing, such as the common problem of users specifying neighborhood relationships (e.g., adjacency matrix in spatial statistics) by developing SBD-driven estimation procedures? How might we take advantage of SBD to enable spatial models to better model geographic heterogeneity, e.g., via spatial ensembles of localized models? Lastly, how can we modify traditional big data tools to calculate spatial algorithms, which tend to be iterative and interdependent (a problem for the MapReduce framework due to the expensive Reduce step)?

3.3 Spatial computing services: spatial cognition first

Traditionally, spatial computing was a skill achieved by only a small number of people and those people were using sophisticated GIS tools that could not be used by ordinary people. Recent advances on GPS enabled mobile devices and location aware applications allowed ordinary people to use location based services. Therefore, there is a need for understanding people's requests [62] and develop new design approaches to make those spatial tools "user-friendly" for ordinary people [39]. In addition, spatial cognitive assistance may allow a more natural way to describe routes that are not named (e.g., alleys behind buildings) and may allow people use landmarks (e.g., turn when you pass the church) for routing purposes. Also, spatial computing may benefit from understanding crowd movement behavior instead of individual's movement behavior. New opportunities arise from the social media context as well. Tweets, messages, posts, etc. may reveal interesting information about the location as well as an early revelation of emergency situation (e.g., hurricane, accident, tsunami, etc.). Finally, people's spatial skills should be improved to leverage more benefits from spatial computing.

3.3.1 Spatial cognitive assistance

Spatial cognition is the study of knowledge and beliefs held by the general public (in contrast to people trained in GIS technology) about location, size, distance, direction and other spatial properties of places and events in the world [62]. As the community of spatial computing technology users grows (to billions), it is crucial that user interfaces employ spatial cognitive language understood by the general public. For example, navigation maps on cellphones use egocentric map orientation (e.g., the top of the map points east if the user is heading east instead of the north- up orientation used by professionals). Second, spatial skills (e.g., localizing, orienting, and reading maps) differ across individuals. Third, spatial information of interest depends on the task at hand. The importance of matching the spatial tool with the spatial abilities of the user has been well documented, with the appropriate feature set varying greatly with the spatial domain [92]. For example, an automated method to provide routing information not based on street names and addresses but on major landmarks aligns much better with traditional human spatial cognition. Spatial systems are now being specialized for a myriad of users including drivers, bicycle riders (both on-street and trail), wheel-chair users, public transit riders, etc.

While providing greater capabilities, there are ways in which the spatial knowledge once held by users has been given over to the system. Spatial cognitive assistance can greatly improve human task performance but also has long-term risks such as de-skilling of the human, promoting a deficit of spatial awareness, and vulnerability to infrastructure failure. Thus, the challenge of spatial cognitive assistance lies in (1) determining which cognitive skills are important to preserve, and which may be allowed to atrophy, (2) identifying the trade-offs between task performance and skill retention (and robustness to disaster), (3) designing spatial cognitive assistance to improve users knowledge and skills (not just immediate task performance), and (4) developing means of evaluating the effectiveness of spatial cognitive assistance systems Investigating what it will take to avoid these problems will be an important undertaking in realizing the potential gains of improving the knowledge and skills of technology users in the population, increasing task engagement while reducing distraction and improving safety, and making populations more robust in the face of disaster or infrastructure failure.

3.3.2 Spatial computing for human-human interaction/collaboration

Human-centered spatial computing is a fundamental and overarching set of principles governing the design, implementation, and use of spatial technologies that goes far beyond the design of effective user interfaces. It promises new interactive environments for improving quality of life [6] for all humans (e.g., enabling human to human interaction via spatial technology). Already, spatial computing has enabled new types of interaction with locationbased social media, organizing activities such as Smart Mobs (spontaneous groupings of people for a single purpose such as coordinating location movement) and Participative Planning (e.g., collaborative design of a landscape, bridge, etc.). It points towards the augmentation of human cognition through the careful design of technologies to improve natural spatial abilities and discourage atrophy of key critical talents and skills. Research in this area could lead to dramatic advances in multiple fields, including more effective management of and response to emergency situations, the minimization of the technology gap between diverse segments of the population, the efficient and ethical use of crowdsourcing and social sensors for spatial data, and making energy consumption transparent in order to empower users to conserve resources with less effort, potentially saving billions of dollars every year.

Key research directions include understanding spatial human interaction in small (e.g., proximal interactions) and large (crowd-sourcing, flash-crowds) settings. Additional questions that merit investigation are: How are geo-social groups formed? How are geo-social groups spatio-temporally organized? What are the spatio-temporal signatures of group behaviors of interest (e.g., compliant, non-compliant)? What factors influence spatio-temporal cognition? What are the dynamics of spatial cognition in a group? What are the shared perceptions of space and time?

3.3.3 Context-aware spatial computing

Context refers to the set of circumstances or facts that surround a particular event or situation (e.g., who is tweeting or speaking, where they are, physical features in the situation, etc.). The spatio-temporal context of a person or device includes their location, places, trajectory, as well as related locations, places, and trajectories. Today, spatial computing systems often use the current location of a user to customize answers. For example, a search by a traveler for a gas station or ATM often lists the nearby instances. However, the context of the route and destination may enhance the place recommendation so that gas stations or ATMs that the traveler has already passed are not recommended.

Interesting future research directions in spatial cognition that account for context include investigating how average users interpret Tobler's first law of geography, i.e., the notion that "Everything is related to everything else, but near things are more related than distant things" [90], as a basis for map visualization (spatialization) of other information (e.g.,

news topics). Do people assume that distances between items in visualizing a map are proxies for similarities between items? In general, do maps and geographic context affect the spatial cognition, abilities, and skills of people, and local populations? If spatial cognition varies across different geo-contexts (e.g., places, countries, regions), how should spatial computing systems accommodate the geographic heterogeneity? How may one predict the favorite places for a person in a new city based on his/her home city trajectories in a privacy protected manner? Next-generation spatial computing will aim to identify the fundamental axes/ dimensions of context-aware computing (space, time, and purpose), as well as include common variables, taxonomies, and frameworks to fuse these axes. Future technologies [40] will strive towards building systems, products, hardware, methods, and services that can ally/differentiate computation along these axes. Finally, there is an important exception to Tobler's first law, known as teleconnections, which will also demand attention. Teleconnections (e.g., El Niño/ La Niña events) play a crucial role in climate science and must also be accounted for in next-generation spatial computing systems.

3.3.4 Improving spatial abilities and skills in students

Spatial abilities and skills can be described as the ability of using and working with spatial data. Such abilities include navigation, learning spatial layouts as well as mental rotation, transformation, scaling and deformation of physical objects across space-time (e.g., spatial reasoning), etc. Spatial skills strongly predict who will go into and succeed in science, technology, engineering, and math (STEM) fields [90]. While spatial skills are a particularly important component of scientific literacy, they are often overlooked. As the National Science Board [91] recently observed, "a talent highly valuable for developing STEM excellence - spatial ability - is not measured and hence missed" (p. 9). Nowadays, there is a need for people who have STEM skills and can handle STEM intensive jobs. People can be recruited for STEM education using spatial training. Also people's spatial skills can be improved using education programs in different levels of educations (i.e., K-12, undergraduate, graduate). Significant challenges lie in how to improve the knowledge and skills of technology users in the general population. How do we increase spatial task engagement and reduce distraction, while improving safety? Which spatial skills are weakened from use of spatial computing (e.g., map localization)? How can people's skills be altered on spatial thinking and STEM learning? How do we effectively structure educational opportunities to serve students talented in spatial ability? How may STEM talent be further developed by using advances in spatial computing? How may spatial computing be designed to further strengthen spatial abilities of interest to STEM disciplines?

3.4 Cross-cutting issues and interfaces

Emerging spatial computing sciences, systems, and services give unprecedented opportunities for research and application developments that can revolutionize our ways of life and in the meantime lead to new spatial-social questions about privacy. An example of the potential may be seen in the ubiquity of GPS-enabled devices (e.g., cell-phones) and location-based services. As localization infrastructure and map data sets reach indoors, there is expectation that the support that existed for an outdoor context will also be available indoors [52]. An example of the risks is the issue of geo-privacy. While location information (GPS in phones and cars) can provide great value to users and industry, streams of such data also introduce privacy concerns of stalking and geo-slavery [25, 35]. Since they think location information may affect their privacy, many people still does not use mobile commerce [49, 55]. Moreover, attempts from computer science field caused more harm than good. Spatial computing research is needed to address many questions such as whether people reasonably expect that their movements will be recorded and aggregated [71].

3.4.1 Ubiquitous computing

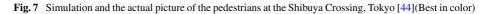
Ubiquitous computing is computing everywhere, anytime. It is computing indoors as well as outdoors, bio-spatial as well as geo-spatial, spatially aware, but also spatially contexualized. We believe, in the coming decade, spatial computing will need enable location based services indoors where people spend 90 % of their lives. As localization infrastructure and map data sets reach indoors, there is an expectation that the support that existed for an outdoor context will also be available indoors. For example, visitors to an office building may expect GPS service on their phone to lead to them to a particular room in the building. How do notions such as nodes, edges, shortest paths, average speed, etc., translate in an indoor context? In other words, localization infrastructure and map data sets are being challenged to keep up with us wherever we go. How should scalability, where architectures are faced with handling massive amounts of spatial data in real time be addressed? How may the spatiotemporal data collected at various resolutions be served (commensurate with the application requirements)? How do we verify the quality of the spatiotemporal data, enabling error propagation that flows with the served data?

Although spatial databases have traditionally been used to manage geographic data, the human body is another important low-dimensional physical space that is extensively measured, queried and analyzed in the field of medicine. The 21st century promises a spatiotemporal framework for monitoring health status over the long term (automated analysis of dental X-rays, mammograms, etc.) or predicting when an anomalous decay or growth will change in size. A spatial framework may play an important role in improving healthcare quality [18] by providing new avenues of analysis and discovery on the progression of disease and the treatment of pathologies (e.g., cancer). Answering long term questions based on spatial medical data sets gathered over time poses numerous conceptual and computational challenges such as developing a reference frame analogous to latitude/longitude for the human body, implementing location determination methods to know where we are in the body, developing routing techniques [80, 83, 85] in a continuous space where no roads are defined to reduce the invasiveness of certain procedures, defining and capturing change across two images for understanding trends, and scalability to potential petabyteand exabyte-sized data sets. Developing a reference frame for the human body entails defining a coordinate system to facilitate looking across snapshots. Rigid structures in the body such as bone landmarks provide important clues as to the current spatial location in relation to soft tissues. This has been used in Stereotactic surgery to locate small targets in the body for some action such as ablation, biopsy or injection [20, 56]. Although the reference frame might be useful in defining a coordinate system, location determination is needed to pinpoint specific coordinates in the body. An analogy is using GPS to determine one's location on the earth. If we know our location in the body, it becomes possible to answer routing questions but routing based on the body's spatial network over time is a difficult task given that the space is continuous. An example of this problem is to find the shortest path to a brain tumor that minimizes tissue damage. What are corresponding definitions of shortest path weight and paths for routing in the human body?



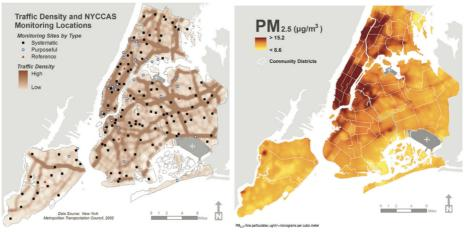
(a) Simulated Crowd





3.4.2 Persistent sensing and monitoring

Advances in Sensing and Monitoring will enable the next frontier in human and environmental health. For example, tele-health is a critically emerging market that is expected to become a significant portion of the \$2.5 trillion health- care market. Supporting emerging applications of sensor-based environmental monitoring with relevance to human security and sustainability will be of critical importance. The possibilities are endless and include micro-robots within the human body for real-time and active health monitoring; detecting, extracting, modeling, and tracking anomalies and abnormalities (new phenomena); largescale monitoring and modeling of the surrounding environment to study its effect on public



(a) Traffic Density and NYCCAS Monitoring Locations

(b) NO_2 Pollution

Fig. 8 Air samples from 150 sites (**a**) across the five neighborhoods of New York in 2009. Pollutants such as NO_2 (**b**) can cause serious health problems [3]

health [12, 57, 75, 77, 88]; and empowering the interactions between the physical and virtual worlds, e.g., through augmentation, personalization, context awareness, immersion, and integration. The research challenges stem from modeling user intent and behavior, presenting outcomes of user inquires using new 3D interfaces that provide understandable context and enable early error detection, on-demand disparate data integration that evolves with emergent behavior, and real-time data analysis, modeling, and tracking of crowd movements (Fig. 7), human [96] and environmental events and phenomena. The late 20th century saw focus mainly on historical records or very short-term forecasts of a few days. The 21st century requires future projections for the medium term extrapolating sensor data via geographical models such as with climate data [76]. For example in Fig. 8 the output of a traffic density monitoring system is compared with a NO_2 air pollution levels to determine the effect of vehicles on air quality [3]. Such examples gives rise to questions such as: How do we conceptualize the spatio-temporal world measured by sensors? How do we explain sensor-observed spatio-temporal phenomena through the application of appropriate methods of analysis, and models of physical and human processes? How do we use spatio-

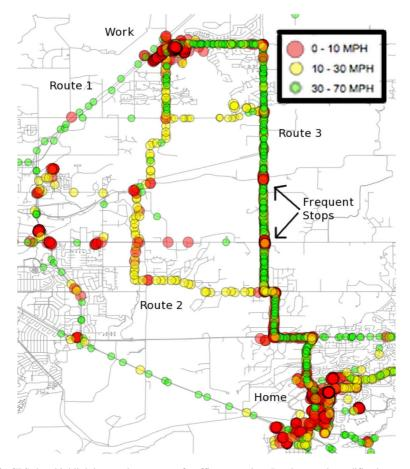


Fig. 9 GPS data highlighting road segments of traffic congestion. Road network modifications may help reduce congestions [30]. (Best in color)

temporal concepts to think about sensor-observed spatio-temporal phenomena? What are scalable and numerically robust algorithms for spatial statistical [38] modeling? What are algorithm design paradigms [46] for spatio-temporal problems that are NP-hard? Or that violate the dynamic programming assumptions of stationary ranking of candidates?

3.4.3 Trustworthy localization and transportation systems

Spatial Computing is expected to produce tools, procedures, and an infrastructure for rapid development, evaluation, and deployment of Intelligent Transportation Systems. With potential savings of 2.9 billion gallons of wasted fuel, six million crashes per year, 4.2 billion hours of travel delay, and \$80 billion in the cost of urban congestion, next-generation trustworthy intelligent transportation systems (e.g. Waze [93]) have tremendous transformative potential for society [59]. Figure 9 illustrates this by an example and shows hotspots of congested route segments that may help drivers to avoid congestions as well as help officials plan road network modifications. In order to realize increased safety, optimized travel, reduced accidents and fuel consumption, and increased mobility of objects, there are several challenges that must be overcome including understanding the privacy issues that users have in sharing their spatio-temporal trajectories and creating a trusted environment for the release of location data; online auditing that enables users to verify the usage of their location, activity, and context data (who is using the user's data and for what purpose and at what time); establishing quality- based user contracts that mandate systems to offer quality guarantees with error correction mechanisms; and enabling collaborative use of spatial computing systems by communities of location-based social network users.

A significant research challenge toward the realization of trustworthy transportation systems is to develop privacy- preserving protocols for efficiently aggregating spatio-temporal trajectory data with the goal of providing information about motion flows without revealing individual trajectories. Another major research direction toward enabling trust in transportation systems is the verification of the integrity and completeness of the results of geospatial queries to defend not only against inadvertent data loss and corruption (e.g., caused by faulty hardware and software errors) but also against malicious attacks (e.g., aimed at causing traffic congestion). Relevant research should evaluate recent advances in applied cryptography and secure data management, such as authenticated data structures (e.g., [42]), differential privacy (e.g., [26]), and oblivious storage (e.g., [41]) in the context of spatial computing needs, e.g., location authenticity despite GPS-spoofing and other location manipulation technology? Even if location authentication is secure, is it robust and precise enough to guarantee usability for consumers? What type of location authentication is possible without requiring all-new Internet infrastructure?

3.4.4 Understanding geo-privacy concerns

Spatial computing has been advanced by the state of the art technologies in GPS devices and wireless communications (previously in eighteenth century, even longitude problem was one of the hardest problems [87]) [28, 34, 74]. On the end-user side, the widespread use of smart-phones, handheld devices and tablets has added new dimensions to spatial and temporal computing. Every click on a smart-phone bears information about the individual's behavior. Every screen touch and every step we take with a smart-phone in our pocket indicates where we've been and where we're heading, what we've been doing and what we plan to do, where we live and where we work, the places we visit and the movies we watch, our likes and our dislikes, what we do on our own and what we do jointly with friends [94]. The future calls for data management systems that pay attention to the knowledge discovery and behavior mining of individuals given their spatio-temporal footprints. At the same time, however, addressing user geo-privacy concerns will have to remain a priority. Individuals and groups are keenly interested in the ability to seclude geospatial information about themselves and thereby reveal their geospatial information selectively. Already, many location-based services are held back in the marketplace due to perceived threats to user privacy [59]. Optimists predict that a new generation of location-based services can be built that fully respects individual user privacy. Others fear that the geo-privacy problem is a dead end and that the only feasible solution is to "secure" users' personally identifying information (PII), including their location, in cages that are accessible by (and only by) trusted parties.

4 Geo-privacy policy

United States policy makers have the opportunity to take the lead in the global race to establish a new geo-privacy paradigm. Achieving a consensus across American society, public safety will increase the likelihood that the United States will establish industry clusters in the geo-privacy realm, without spooking consumers. If we don't clarify soon what can and can't be done with users' geo-data, we will lack the legislation and directives needed to protect U.S. jobs as well as its competitive advantage on a global scale as many European countries have already began work in this area [37].

4.1 Geo-privacy groups, interests and risks

Given the competing interests and risks among stakeholders, it is extremely challenging to develop geo-privacy policies acceptable to all groups. There is a need for deep conversations spanning these groups to identify common ground. We suggest a few possible approaches to begin this conversation. As summarized in Table 3, sustainable geo-privacy policy emerges from the balance of civil society, economic prosperity, public safety, and policy makers.

Geo-privacy policy affects civil society, economic prosperity, public safety, and policy makers. Consumers may reap the rewards of location-based services and other spatial computing related technologies while being provided with certain basic protections. Companies are concerned with reducing liability amid policy uncertainty. Geo-privacy policy is critical due to the increased consumer concern about intrusion into their daily lives and the mounting pressure on Internet giants such as Facebook, Google [31], and Microsoft to adjust to the new mobile world. For example, the New York Times (NYT) reported: "Making money will now depend on how deftly tech companies can track their users from their desktop computers to the phones in their palms and ultimately to the stores, cinemas and pizzerias where they spend their money. It will also depend on how consumers - and government regulators - will react to having every move monitored." Public safety will benefit from improved geotargeting and geo-precision during emergencies and increasing public trust and compliance. On the other hand, public safety officials risk false alarms due to lack of geo-precision leading to mistrust and lower compliance as well as potential loss of lives both by the public and first responders. Policy makers have a tremendous opportunity to spur the economy by unleashing m-commerce market through geo-innovations but they risk public trust. Technology has many possibilities but geo-privacy policy is indispensable in unleashing its full potential.

Group	Interests/Opportunity	Risks
Civil Society	free services	- one rogue employee away from
	better guarantees	major geo-privacy breach due to
	on privacy and	location trace collection by many orgs,
	legal, recourse	- open web apprehensive orgs may
		move away from open computing
		platforms (e.g., web) reducing
		transparency and equal access.
		- increase technology divide
		between haves and have-nots
Economic Entities	Reduce liability	- liability, major lawsuits, backlash
	of services	- policy uncertainty, draconian
	- Policy uncertainty	legislation,,reputation
	is reduced by, balance	
	of civil society	
	(avoid spooking	
	consumer).	
Public Safety	- better geo-targeting,	- false alarms due to lack of
	geo-precision of	geo-precision leading to mistrust
	warnings,	and lower compliance
	- increasing public	- potential loss of lives of
	trust and compliance	public and first offenders
Policy Makers	- spur economy	- lowering public trust by
	by unleashing	not protecting rights
	m-commerce	
	market through	
	geo-innovations	

Table 3 Groups, interests and risks to consider for geo-privacy policy

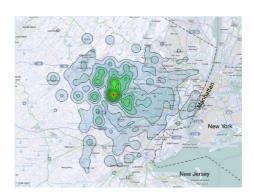
4.2 Geo-privacy policy conversation starters

The U.S. needs to have a public discussion of geo-privacy issues. Starting and maintaining such a discussion is challenging, but essential to timely policy formulation. Table 4 lists several geo-privacy policy conversation starters.

Table 4 Geo-privacy policy conversation starters

- 1. Emergencies are different (E-911)
- 2. Differential geo-privacy can improve saftey (E-911 PLAN, CMAS)
- 3. Send apps to data, not vice-versa (e.g., eco-routing)
- 4. Transparent transactions for location traces for increased consumer confidence
- 5. Responsible entities for location traces (Credit-bureau/census,
 - HIPPA++ for responsible parties)

Fig. 10 Laborshed of Morrison, NJ. Anonymous location data from cellular phone networks illustrates how people live and work [13]. (Best in color)



We believe the conversation needs to begin where there is likely to be easy agreement among stake holders, such as natural disasters and emergency response. Policy must facilitate response to emergency scenarios such as was done in the past for enhanced 911 (E-911) [47]. The second conversation starter extends this idea for differential geo-privacy where the chance of learning new information about an individual is minimized while maximizing the accuracy of queries. An example is geo-targeting during emergencies such as hurricanes or earthquakes where affected populations are warned without the need to store their locations (e.g., the Commercial Mobile Alert System (CMAS)). The third conversation starter advocates sending applications to data on personal devices (e.g., cellphones, vehicleembedded personal computers) instead of vice-versa, which has tremendous promise in facilitating fuel-saving eco- routing services as otherwise people may hesitate to send their GPS trace information to a third party. Geo-privacy risks are minimized assuming such applications are tested and certified to avoid data leaks. The fourth conversation starter calls for maintaining transparent transactions where information such as the location traces and volume of transactions are made available to an individual by entities that collect such information. Additionally, the purposes for which such information is collected should be specified up front (i.e., before or at collection) and the subsequent use of location traces should only be for the previously agreed upon purposes. The fifth conversation starter concerns the creation of responsible entities for storing location traces (e.g., the credit bureau or census) for publishing geo-statistics while protecting confidentiality. For example, geostatistical data such as hourly population counts of different areas could be aggregated to support urban planning, traffic management, etc. For example in Fig. 10, anonymous location data from cell phone network was used to determine the work and life trends of people in Morrison, NJ which may help urban informatics planning tasks. The idea behind GPS data collection is to not widely distribute any of the GPS-tracks and instead "secure" the user's personally identifying information, including location, in caches that are accessible by (and only by) trusted parties or applications that are sent to the data. Geo-privacy in spatial computing is a unique discipline, as it requires experts from both a data mining and security perspective.

4.3 Cross cutting benefits of geo-privacy policy

Policy makers have already had a major impact on spatial computing through policies that enabled Enhanced 911 (E-911) [47] for linking with appropriate public resources, GPS for

use by the general public, and CMAS. Great opportunities lie ahead in the leveraging of users' locations and expected routes in proactive services and assistance, ad impressions, and healthcare. Many of these benefits are described in the 2011 McKinsey Global Institute report, which estimates savings of "about \$600 billion annually by 2020" in terms of fuel and time saved [59] by helping vehicles avoid congestion and reduce idling at red lights or left turns. With proper geo-privacy policies in place, spatial computing may more effectively assist vehicles avoid congestion via next-generation routing services. Eco-routing may leverage various forms of Spatial Big Data to compare routes by fuel consumption or greenhouse gas emissions rather than total distance or travel-time. Policy makers have an opportunity to improve consumer confidence in the use of eco-routing by paving the way for the construction of a new generation of location based services while fully respecting individual user privacy.

5 Final considerations

In the following years, spatial computing will create huge number of opportunities for scientists. However, societal impact needs to be taken into account. It is vital that U.S. policymakers clarify users' geo-privacy rights. Without that it will be difficult for spatial computing to achieve its full transformative potential. We must also acknowledge the unique and daunting computational challenges that working with spatio- temporal data poses.

Successfully harnessing the potential of these datasets will require significant U.S. investment and funding of spatial computing research. Currently most spatial computing projects are too small to achieve the critical mass needed for major steps forward. Federal agencies need to strongly consider funding larger and bolder efforts involving a dozen or more faculty groups across multiple universities. Bolder ideas need to be pursued perhaps by leveraging existing mechanisms such as: NSF/CISE Expeditions in Computing, NSF Science and Technology Centers (STC), NSF Engineering Research Centers (ERC), U.S.-DoD Multi-disciplinary University Research Initiative (MURI), NIH Program Project Grants (P01), U.S.-DoT University Transportation Centers (UTC), U.S.-DoE Advanced Scientific Computing Research (ASCR) Centers, and U.S.-DHS Centers of Excellence.

Furthermore, spatial computing scientists need more institutional support on their home campuses. Beyond one- time large grants, it will be necessary to institutionalize spatial computing research programs to leverage enduring opportunities as acknowledged by a large number of research universities establishing GIS centers (akin to computer centers of the 1960's) on campus to serve a broad range of research endeavors including climate change, public health, etc. Given its cross-cutting reach, NSF/CISE can establish computer science leadership in this emerging area of critical national importance by creating a dedicated enduring research program for spatial computing parallel to CNS, IIS, and CCF.

A number of agencies have research initiatives in spatial computing (e.g., the National Cancer Institute's Spatial Uncertainty: Data, Modeling, and Communication, and the National Geospatial Intelligence Agency's Academic Research Program (NARP)). However, spatial computing and the agencies themselves could benefit from multi- agency coordination to reduce competing projects and facilitate interdisciplinary and inter-agency research. Spatial computing already shows its success with various economic benefits and these benefits can be multiplied by spatial computing research.

Acknowledgments This document is a direct outcome of the Computing Community Consortium (CCC) visioning workshop [17] From GPS and Virtual Globes to Spatial Computing-2020, held at the National Academies' Keck Center, September 10th-11th, 2012. It was created in response to the need to arrive at a convergence of interdisciplinary developments across geography, computer science, cognitive science, environmental science, etc. The workshop sought to promote a unified agenda for spatial computing research and development across U.S. agencies, industries (e.g., IBM, Microsoft, Oracle, Google, AT&T, Garmin, ESRI, UPS, Rockwell, Lockheed Martin, Navteq, etc.), and universities. The workshop program exhibited diversity across organizations (e.g., industry, academia, and government), disciplines (e.g., geography, computer science, cognitive science, environmental science, etc.), topics (e.g., science, service, system, and cross-cutting), and communities (e.g., ACM SIGSPATIAL, UCGIS, the National Research Council's Mapping Science Committee, etc.).

The program consisted of opening remarks from the CCC and National Science Foundation (NSF) during which spatial computing was defined, and community consensus and the challenges of diversity were articulated. There was a panel on disruptive technologies (graphics and vision, interaction devices, LiDAR, GPS modernization, cell phones, indoor localization, internet localization, and cloud computing) as well as a panel on national priorities [comprising officials from the Department of Defense (DoD), Department of Energy (DoE), Department of Transportation's (DOT) Research and Innovative Technology Administration (RITA), National Institute of Environmental Health Sciences (NIEHS) within the National Institutes of Health (NIH), NASA, Department of Homeland Security (DHS) Science and Technology Directorate (S&T), and NSF's EarthCube, and chaired by White House Office of Science and Technology Policy (OSTP) Senior Advisor to the Director Henry Kelly]. The program featured breakout sessions grouped by SC science, system, services and cross-cutting areas. The workshop concluded with a synthesis and reflection during which the success in bringing multiple disparate communities together was acknowledged and missing topics (e.g., national grid reference systems, measurement databases, etc.) were identified.

We thank the Computing Community Consortium (CCC), including Erwin Gianchandani (formerly CCC, now at NSF), Kenneth Hines (CCC), and Hank Korth (CCC Liaison, Lehigh University). We thank Emre Eftelioglu, Zhe Jiang, Michael Evans, Dev Oliver, and Venkata Gunturi from University of Minnesota. We also thank contributors to the Vision and Challenge Paper Track at the 12th International Symposium Spatial and Temporal Databases [7]. We thank Kim Koffolt for improving the readability of this report. We also thank the advising committee and the organizing committee for their direction and leadership. We also thank to National Science Foundation and U.S. Department of Defense for their support.

Appendix A: Emerging applications

Spatial computing is paving the way for the realization of compelling visions in many domains. Below, we provide some examples, which include applications in national security, climate data analytics, and transportation, to name a few.

A.1 National security agency (NSA)

Of interest is knowing where more attention should be focused, knowledge discovery about entities, relationships, events, and questions, gleaning sufficient information to answer relevant questions and knowing what questions can be answered with current information. Challenges include big data, heterogeneous data (with differing resolution, confidence/trust/certainty, diagnosticity, and intentionality), data with spatial and temporal bias, and the ability to detect changes, trends, and anomalies.

A.2 National geospatial-intelligence agency (NGA) [22]

With the exponential growth in influx of images from a large variety of sensors (still through motion), high-end analytical processes that rely on accurate geospatial data as starting point are needed for registration, fusion, and activity-based intelligence or human geography analytics. Expectations of continuous improvements to geolocation accuracy continue to grow

and rigorous Photogrammetry- based geo-positioning capabilities have become critical in developing a foundation for advanced GEOINT production [65] and exploitation [67].

A.3 National institute of environmental health sciences (NIEHS)

Spatial aspects, e.g., neighborhood context [88], are critical in understanding many contributors to disease including environmental toxicant exposure as well as human behavior and lifestyle choices. This exposome, a characterization of a persons lifetime exposures, is becoming an increasingly popular subject of research for public health [77].

A.4 National cancer institute (NCI)

Epidemiologists use spatial analysis techniques [12] to identify cancer clusters [75] (i.e., locations with unusually high densities) and track infectious disease such as SARS and bird flu.

A.5 National aeronautics and space administration (NASA)

Climate data is becoming more important to a wide range of applications. Spatial computing is important in the climate domain for climate data analytics which involves large, complex data sets. Server-side analytics and agile delivery of capabilities will be crucial for supporting spatio-temporal analytic code development and the technical capacity to build high-performance, parallel storage systems for spatio-temporal data collection (e.g., the idea of canned, canonical spatio-temporal ops is very appealing).

A.6 NSF earthcube

Both science and society are being transformed by data. Modern geo-science involves large heterogeneous datasets and computationally intensive, integrative, and multi-scale methods. Multidisciplinary collaborations across individuals, groups, teams, and communities are needed to address the complexity. The current sea of data from distributed sources, central repositories, sensors, etc., is ushering a new age of observation and analytics. Earthcube is trying to address these new realities by developing a distributed, community-guided cyber infrastructure to publish, discover, reuse, and integrate data across the geosciences.

A.7 NSF SEES

Support is needed for the constellation of problems in the geosciences the core evolving basic and applied sciences of understanding the entire Earth and its physics (e.g., ocean, atmosphere and land), biology (e.g., plants animals, ecology), sociology (e.g., sustainable economic development, human geography), etc. For example, there is a growing need for a cyber- infrastructure [11] to facilitate our understanding of the Earth as a complex system. Technological advances have greatly facilitated the collection of data (from the field or laboratory) and the simulation of Earth systems. This has resulted in exponential growth of geosciences data and the dramatic increase in our ability to accommodate complexity in models of Earth systems. These new data sources, referred to as Spatial Big Data, surpass the capability of current spatial computing systems to process efficiently. New research

into massively scalable techniques for processing and mining Spatial Big Data via novel cyber-infrastructures will be key for Geo-Informatics.

A.8 U.S. department of transportation (DOT)

With the advances in spatial computing technologies (e.g., IntelliDrive, navigation, gps, etc.), novel transportation interactions are being sought such as vehicle to vehicle communications (speed, location, brake status, etc.) and vehicle to infrastructure communications (e.g., curve speed warning, red light violation warning, etc.) for improving situational awareness (where a vehicle can see? nearby vehicles and knows roadway conditions that remain unseen to the driver) and reducing or even eliminating crashes through driver advisories, warnings, or vehicle control augmentation. Spatial Computing will enable connections among moving objects such as cars, pedestrians, and bicycles, to help avoid collisions or coordinate movement using Dedicated Short Range Communications (DSRC). Transportation agencies and automotive manufacturers are pursuing this vision under the IntelliDrive initiative [34, 79]. For example, the U.S.DOT recently announced a challenge to explore the question: When vehicles talk to each other, what should they say?, aiming to make driving safer and more efficient [5].

A.9 U.S.DOJ/NIJ

Public safety professionals use spatial analysis to identify crime hotspots to select police patrol routes, social interventions, etc.

A.10 FAA

Current air-traffic control systems rely on radar. Due to the imprecision of this technology, large gaps between aircraft are required to ensure safety and avoid collisions. Consequently, the air space over America has become more and more congested, with the military needing to open up reserved air space over holiday weekends. If air traffic control systems were switched to a next-generation GPS-based system, the large gaps between aircraft would no longer be needed as the traffic controllers would have much more precise data. The Federal Aviation Administration (FAA) is actively exploring this vision to relieve congestion in many air corridors [34].

A.11 U.S.DOE

Interesting new opportunities exist for bio-fuels and eco-routing. For bio-fuels, there is the challenge of diminishing returns due to their relatively low energy content and the inherent trade-off between the energy required for processing and transportation versus the energy produced. Therefore, determining the location of bio-fuel processing plants is an important consideration. GPS navigation services [28] are just beginning to experiment with providing eco-routes which aim to reduce fuel consumption, as compared to reducing distance traveled, or time spent. These techniques along with smarter suggestions for ride sharing and public transportation will enable significant fuel conservation. The rise of Spatial Big Data may enable computers to suggest not only compatible ride- share partners, but they may

lead to retooled bus routes based on the spatio-temporal movements of individuals. With these new data sources, can we develop efficient and privacy-preserving techniques to automatically suggest public transportation, compatible ride-share partners and smart driving routes [5, 79]?

A.12 DHS

The Department of Homeland Security provides the coordinated, comprehensive federal response in the event of a terrorist attack, natural disaster or other large-scale emergency while working with federal, state, local, and private sector partners to ensure a swift and effective recovery effort. They focus on three critical components of emergency management: incident management, resource management, and supply chain management. Overall, the efficacy and performance of emergency management depend not only on how well each individual component performs but, more important, on the performance of the overall integrated system.

A.13 FCC

The Federal Communications Commission is collaborating (with FEMA and the wireless industry) on the Commercial Mobile Alert System (CMAS) for geo-targeting emergency alerts to specific geographic areas through cell towers, which pushes the information to dedicated receivers in CMAS-enabled mobile devices. The potential of this system is already evident due to recent events when hurricane Sandy flooded the streets of Manhattan and many New Yorkers received text message alerts on their mobile phones that strongly urged them to seek shelter.

A.14 IBM smarter planet

The initiative seeks to highlight how forward-thinking leaders in business, government and civil society around the world are capturing the potential of smarter systems to achieve economic growth, near-term efficiency, sustainable development and societal progress [69, 98].

A.15 ESRI geo-design

Geodesign [10] provides a design framework and supporting technology for professionals to leverage geographic information, resulting in designs that more closely follow natural systems. These systems can be used for monitoring a variety of Earth resources (e.g., agriculture fields, fresh water lakes, etc.) and trends (e.g., deforestation, pollution, etc.) for timely detection and management of problems such as impending crop failures and crop-stress anywhere in the world.

A.16 Many more

In addition to these examples, numerous problems faced by many organizations are pushing the limits of spatial computing technology.

Appendix B: Representative spatial computer science questions

B.1 Collaborative systems

How can computation overcome geographic constraints such as transportation cost, language [2] and cultural variation across locations?

B.2 Theory and algorithm design

Can we design new algorithm paradigms for spatio-temporal problems, as these problems violate the dynamic programming assumptions of stationary ranking of candidates? How can one design robust representations and algorithms for spatio-temporal computation to control the approximation errors resulting fro discretization of continuous space and time? What are scalable and numerically robust methods for computing determinants of very large sparse (but not banded) matrices in context of maximum likelihood parameter estimation for spatial auto-regression mode?

B.3 Software

For the best balance between performance and flexibility, what it the appropriate allocation of spatial data-types and operations across hardware, assembly language, OS kernel, run-time systems, network stack, database management systems, geographic information systems and application programs?

B.4 Hardware

Which spatio-temporal computations are hard to speed up with GPUs? multi- core? mapreduce? Which benefit? How may one determine location of a person (or device) despite challenges of motion, GPS-signal jamming, GPS-signal unavailability indoor, etc.?

B.5 Security and privacy

How may one authenticate location of a person or device despite the challenges of motion, location-spoofing, physical trojan-horses, etc.? Does GPS-tracking violate privacy? What is the relationship between the resolution of spatio-temporal data and privacy? How do we quantify privacy of spatio-temporal data? What computational methods can enhance the privacy of spatio-temporal data?

B.6 Networks

How may one determine, authenticate and guarantee the location of an Internet entity (e.g., client, server, packet) despite autonomy, heterogeneity, transparency, etc?

B.7 Data - database

How may we reduce the semantic gap between spatio-temporal computations and primitives (e.g., ontology, taxonomies, abstract data-types) provided by current computing systems? How do we store, access, and transform spatio-temporal concepts, facilitating data sharing, data transfer, and data archiving, while ensuring minimum information loss? How do we

fuse disparate spatial data sources to understand geographic phenomena or detect an event, when it is not possible via study of a single data source?

B.8 Data - data analytics

How may machine learning techniques be generalized to address spatio-temporal challenges of auto-correlation, non-stationarity, heterogeneity, multi-scale, etc.? How can we elevate data analytics above current engineering practices to incorporate scientific rigor (e.g., reproducibility, objectiveness)? How can spatio-temporal data be analyzed without compromising privacy? How can frequent spatio-temporal patterns [19] be mined despite transaction-induced distortions (e.g., either loss or double-counting of neighborhood relationships)? How can data analytic models be generalized for spatio-temporal network data (e.g., crime reports in cities) to identify patterns of urban life? What can be mined from geo-social media logs, e.g., check-ins, mobile device trajectories, etc.? How may one estimate evacuee population? Traffic speed and congestion? Urban patterns of life?

B.9 Visualization, graphics

How may one visualize spatio-temporal datasets with uncertainties in location, time and attributes? How can we automate map creation similar to attempts in the database field to automate database administration tasks (e.g., index building, etc)?

B.10 Artificial intelligence

What are components of spatial intelligence? Can computers have as much spatial intelligence as humans?

B.11 Spatial reasoning

How can computational agents reason about spatio-temporal concepts (e.g., constraints, relationships)?

B.12 Spatial cognition

How can spatial thinking enhance participation in STEM fields? How do humans represent and learn cognitive maps? What is impact of GPS devices on human learning? What is the spatial computing impact of changing to a mobile ego-centric frame of reference from an earth-centric frame such as latitude, longitude, and altitude?

B.13 Human computer interaction

How can user interfaces exploit the new generation of miniature depth cameras that will be integrated with mobile and wearable devices? What kinds of interaction tasks can be performed more efficiently and more accurately with these systems? How can ubiquitous interactive room-scale scanning and tracking systems change the way in which we interact with computers and each other? How can we create user interfaces that bridge the gap between spatial computing "in the small" (typically on indoor desktop systems with stereo displays and precise 3D tracking) and spatial computing "in the large" (typically outdoors using coarse GNSS on mobile/wearable devices)?

Appendix C: Platform trends

The main platform trends stem from Graphics and Vision, Interaction Devices, LiDAR, GPS Modernization, Cell Phones, Indoor Localization, Internet Localization, and Cloud Computing. These platform trends are summarized below.

C.1 Graphics and vision

Increases in the scale and detail of virtual models are driven by the desire for worlds that are more complete, detailed, varying, and realistic. Significant advances in graphics hardware will make it feasible to deal with much larger scales. For larger scale and more detailed models, representation, creation, and usage must be considered. Representation needs to be considered because all details cannot be stored for highly detailed models. Creation is important because precise manual descriptions of virtual models are not possible. Usage is critical because processing with new models is non-trivial and things are possible that were not possible before.

C.2 Interaction devices

The democratization of technology has lead to ubiquitous computation and sensing. Commonly available interaction devices include smartphones (with multi-core CPU, GPU, Wi-Fi, 4G, GNSS, accelerometers, gyros, compass, cameras), game controllers (with Accelerometers, gyros, compass, cameras, depth cameras, electromagnetic trackers), and desktop peripherals (e.g., cameras). New challenges arise in bridging the gap between geospatial and 3D user interfaces (e.g., large to small, outdoors to indoors, coarse to fine, position/ orientation to full body pose, Hz to kHz).

A key trend here is the proliferation of depth camera systems. These first entered consumer devices through game console peripherals designed to sense users a few meters away from the display (Kinect for Xbox). However, there is now a new generation of inexpensive camera-based depth tracking systems for desktop applications that work in the sub-meter and even sub-foot range: Microsoft Kinect for Windows, PrimeSense Carmine, PMD Technologies, SoftKinetic DepthSense, Creative Interactive Gesture Camera). These devices and their SDKs support interactive tracking of 3D full body pose (at a distance), head/hand/finger tracking (up close), and modeling of the environment when the device can be moved around (e.g., KinectFusion).

C.3 Localization

Next generation localization includes image-based, indoor-based, and internet-based techniques. Due to the prevalence of mobile/handheld devices [50] with numerous sensors (e.g., smart phones) and the recent advances in computer vision and recognition, image-based localization is an emerging trend for both indoor and outdoor localization. The idea is to take a query image with a mobile device equipped with sensors (e.g., gyros, GPS, accelerometers), build a geo-tagged image database (preferably 3D), retrieve the "best" match from the database, and recover the pose of the query image with respect to the retrieved image database. This has application in augmented reality and location-based advertising and services. For indoor localization, augmented reality has interesting challenges when dealing with a wide range of scales/resolutions and conditions. Examples of scale include finding a meeting room in a building, finding a paper in the room, finding an equation on the paper, determining which variable is the weighting in the equation, etc. Trends involve optimization for what matters and using all sources (e.g., large + detailed models, constraints, inferences, cloud, etc.). For internet-based localization, tremendous possibilities exist as we move to cm/dm real-time starting with networked differential GPS at sub-meter scales.

C.4 GPS modernization

With land area of approximately 1.5×108 km2, human population of about 7 billion people, number of cell phones at 5.6 billion (80 % of the world), and number of seconds per year at 3.14 x 107, map making at human scales, particularly in developing countries, is a challenge. Interesting opportunities have arisen in geodetic support for disaster relief amid very little data, validation, crowd sourcing, and crowd mapping.

C.5 Mobile devices

With the ubiquity of cellphones, interesting questions arise such as how may one overcome challenges of limited user attention, display, power, etc? How can one accurately determine location (and orientation) of mobile clients in GPS-denied spaces such as indoors and underground? What can be mined from geo-social media logs, e.g., check-ins, mobile device trajectories, etc [45]?

C.6 Cloud computing

The advent of big spatio-temporal data has raised interesting challenges such as which spatio- temporal computations are hard to speed up with cloud computing and which benefit. New challenges in spatio- temporal graphs, streaming spatial data, load balancing, distributed query processing [58] and data partitioning should be considered.

References

- Goce satellite maps the earth's gravity with unprecedented precision. http://www.theguardian.com/ science/2011/mar/31/goce-maps-earth-gravity. Accessed 12 Dec 2013
- 2. Google seach globe. http://data-arts.appspot.com/globe-search/. Accessed 08 Aug 2015
- The new york city community air survey. http://www.nyc.gov/html/doh/downloads/pdf/eode/ comm-air-survey-report.pdf. Accessed 08 Aug 2015
- Precision Agriculture in the 21st Century (1997) Geospatial and information technologies in crop management. The National Academies Press, Washington, DC. http://www.nap.edu/catalog/5491/ precision-agriculture-in-the-21st-century-geospatial-and-information-technologies
- 5. Department of transportation: connected vehicle technology challenge (2011). http://goo.gl/fP8nd
- 6. Abdallah S, Thompson S, Michaelson J, Marks N, Steuer N et al (2009) The happy planet index 2.0: why good lives dont have to cost the Earth. nef (the new economics foundation), London
- Advances in Spatial and Temporal Databases: 12th International Symposium, SSTD 2011: Challenge and Vision Track. Springer. http://sstd2011.cs.umn.edu/ (2011). LNCS 6849
- Al Gore (1998) The Digital Earth: Understanding our planet in the 21st Century, given at the California Science Center, Los Angeles, California, on January 31, 1998
- 9. Alliance CSC Deconstructing precision agriculture: a reception for the house agricultural committee. http://www.soils.org/science-policy/caucus/briefings
- 10. ArcWatch (2011) Designing GeoDesign. http://goo.gl/j31OV
- 11. Atkins D (2003) Revolutionizing science and engineering through cyberinfrastructure: Report of the national science foundation blue-ribbon advisory panel on cyberinfrastructure

- Auchincloss AH, Gebreab SY, Mair C, Roux AVD (2012) A review of spatial methods in epidemiology, 2000–2010. Annu Rev Public Health 33:107
- Becker R, Cáceres R, Hanson K, Isaacman S, Loh JM, Martonosi M, Rowland J, Urbanek S, Varshavsky A, Volinsky C (2013) Human mobility characterization from cellular network data. Commun ACM 56(1):74–82
- Bosker B (2011) Google earth celebrates 1 billion downloads. http://www.huffingtonpost.com/2011/10/ 05/google-earth-celebrates-1_n_995824.html
- 15. Bruder J (2011) In Groupons \$6 Billion Wake, a Fleet of Start-Ups. http://goo.gl/bO0Er. NY Times
- Campbell JB, Wynne RH (2011) Introduction to remote sensing, 5th edn. The Guilford Press. (ISBN: 160918176X)
- 17. CCC Spatial computing workshop. http://cra.org/ccc/events/spatial-computing-workshop/
- 18. CCC (2009) Discovery and innovation in health IT. http://cra.org/ccc/healthit.php
- Celik M, Kang JM, Shekhar S (2007) Zonal co-location pattern discovery with dynamic parameters. In: Seventh IEEE international conference on data mining, 2007. ICDM 2007. IEEE, pp 433–438
- 20. Chin LS, Regine WF (2010) Principles and practice of stereotactic radiosurgery. Springer Science & Business Media
- Chloe Albanesius (2011) Smartphone Shipments Surpass PCs for First Time. What's Next? http://www.pcmag.com/article2/0,2817,2379665,00.asp
- 22. Clapper J (2004) Geospatial-intelligence basic doctrine. National Geospatial Intelligence Agency
- 23. De Berg M, Van Kreveld M, Overmars M, Schwarzkopf O (1997) Computational geometry. Springer
- Devillers R, Jeansoulin R, Goodchild MF (2006) Fundamentals of Spatial Data Quality (Geographical Information Systems series). Wiley-ISTE. (ISBN 978-1-905209-56-9)
- Dobson J, Fisher P (2003) Geoslavery. Technology and Society Magazine. IEEE 22(1):47– 52
- 26. Dwork C (2011) A firm foundation for private data analysis. Commun ACM 54(1):86-95
- Eftelioglu E, Shekhar S, Oliver D, Zhou X, Evans MR, Xie Y, Kang JM, Laubscher R, Farah C (2014) Ring-shaped hotspot detection: a summary of results. In: 2014 IEEE International Conference on Data Mining, pp. 815–820
- of Engineering N. A. (2012) Global Navigation Satellite Systems: Report of a Joint Workshop of the National Academy of Engineering and the Chinese Academy of Engineering. The National Academy Press. (ISBN 978-0-309-22275-4)
- 29. Esri: Understanding Geodesic Buffering. http://www.esri.com/news/arcuser/0111/geodesic.html
- Evans MR, Oliver D, Shekhar S, Harvey F (2012) Summarizing trajectories into k-primary corridors: a summary of results. In: Proceedings of the 20th international conference on advances in geographic information systems. ACM, pp 454–457
- 31. Ewalt DM (2005) Google is everywhere, Forbes. http://goo.gl/U7iJC
- Famiglietti JS, Cazenave A, Eicker A, Reager JT, Rodell M, Velicogna I (2015) Satellites provide the big picture. Science 349(6249):684–685. doi:10.1126/science.aac9238
- Faulkner M, Olson M, Chandy R, Krause J, Chandy K, Krause A (2011) The next big one: detecting earthquakes and other rare events from community-based sensors. In: 2011 10th international conference on information processing in sensor networks (IPSN). IEEE, pp 13–24
- 34. Federal Aviation Administration: Next Generation Air Transportation System. http://goo.gl/Xme87
- 35. Feiner SK (1999) The importance of being mobile: some social consequences of wearable augmented reality systems. In: iwar. IEEE, p 145
- Folger P Geospatial information and geographic information systems (GIS): Current issues and future challenges. DIANE Publishing (2010). Congressional Research Service
- Fuster GG (2013) Security and the future of personal data protection in the european union. Secur Human Rights 23(4):331–342
- Gelfand AE, et al. (2010) Handbook of Spatial Statistics. Chapman and Hall/CRC Handbooks of Modern Statistical Methods. (ISBN: 1420072870)
- 39. Gewin V (2004) Mapping opportunities. Nature 427(6972):376-377
- 40. Glenn JC, Gordon TJ, Florescu E (2007) State of the future. World Federation of United Nations Associations, Washington, DC
- Goodrich MT, Mitzenmacher M, Ohrimenko O, Tamassia R (2012) Privacy-preserving group data access via stateless oblivious ram simulation. In: Proceedings of the twenty-third annual ACM-SIAM symposium on discrete algorithms. SIAM, pp 157–167
- Goodrich MT, Papamanthou C, Nguyen D, Tamassia R, Lopes CV, Ohrimenko O, Triandopoulos N (2012) Efficient verification of web-content searching through authenticated web crawlers. Proc VLDB Endowment 5(10):920–931

- Gunturi V, Nunes E, Yang K, Shekhar S (2011) A critical-time-point approach to all-start-time lagrangian shortest paths: a summary of results. Proc SSTD
- 44. Guy SJ, Chhugani J, Curtis S, Dubey P, Lin M, Manocha D (2010) Pledestrians: a least-effort approach to crowd simulation. In: Proceedings of the 2010 ACM SIGGRAPH/Eurographics symposium on computer animation. Eurographics Association, pp 119–128
- Halpin H, McNeill F (2013) Discovering meaning on the go in large heterogenous data. Artif Intell Rev 40(2):107–126
- 46. Har-Peled S (2011) Geometric approximation algorithms, vol 173. American mathematical society, Providence
- Heinrich B, Heinrich BJ (2003) System and method for enhanced 9-1-1 address development, maintenance and call routing using road access zones. US Patent 6,529,722
- Henderson S, Feiner S (2011) Exploring the benefits of augmented reality documentation for maintenance and repair. IEEE Trans Vis Comput Graph 17(10):1355–1368
- 49. Kamar E, Horvitz E, Meek C (2008) Mobile opportunistic commerce: mechanisms, architecture, and application. In: Proceedings of the 7th international joint conference on Autonomous agents and multiagent systems-Volume 2. International Foundation for Autonomous Agents and Multiagent Systems, pp 1087–1094
- Kathryn Zickuhr AS (2011) 28 % of american adults use mobile and social location-based services. Pew Internet. http://goo.gl/atyd8
- Kemp KK (2007) Encyclopedia of Geographic Information Science. SAGE Publications. (ISBN 1412913136)
- Ki-Joune Li JL (2010) Indoor spatial awareness initiative and standard for indoor spatial data. Proceedings of IROS (2010). Workshop on Standardization for Service Robot, Taiwan
- Kim S, George B, Shekhar S (2007) Evacuation route planning: scalable heuristics. In: Proceedings of the 15th annual ACM international symposium on Advances in geographic information systems, vol 20. ACM
- Krause A, Horvitz E, Kansal A, Zhao F (2008) Toward community sensing. In: Proceedings of the 7th international conference on Information processing in sensor networks. IEEE Computer Society, pp 481– 492
- 55. Krumm J (2009) A survey of computational location privacy. Pers Ubiquit Comput 13(6):391-399
- 56. Levy R (1992) A short history of stereotactic neurosurgery. American Association of Neurosurgical Surgeons Park Ridge, IL
- Lioy P, Rappaport S (2011) Exposure science and the exposome: an opportunity for coherence in the environmental health sciences. Environ Health Perspect 119(11):a466
- Liu DR, Shekhar S (1995) A similarity graph-based approach to declustering problems and its application towards parallelizing grid files. In: Proceedings of the eleventh international conference on data engineering, 1995. IEEE, pp 373–381
- 59. Manyika J, Institute MG, Chui M, Brown B, Bughin J, Dobbs R, Roxburgh C, Byers AH (2011) Big data: the next frontier for innovation, competition, and productivity. McKinsey Global Institute
- 60. McMaster RB, Usery EL (2004) A research agenda for geographic information science. CRC Press
- 61. Minster J, Altamimi Z, Blewitt G, Carter W, Cazenave A, Dragert H, Herring T, Larson K, Ries J, Sandwell D et al (2010) Precise geodetic infrastructure: national requirements for a shared resource. In: AGU fall meeting abstracts, vol. 1, p 03
- 62. Montello DR (2001) Spatial cognition
- 63. Muntz R, Barclay T, Dozier J, Faloutsos C, Maceachren A, Martin J, Pancake C, Satyanarayanan M (2003) IT roadmap to a geospatial future, report of the committee on intersections between geospatial information and information technology. National Academy of Sciences, Washington, DC
- National Institutes of Health (NIH) (2011) Spatial uncertainty: data, modeling, and communication (R01). http://grants.nih.gov/grants/guide/pa-files/PA-11-238.html
- National Research Council (2006) Priorities for GEOINT research at the National geospatial-intelligence agency. National Academies Press. ISBN: 9780309101493
- National Research Council (2007) Successful response starts with a map: improving geospatial support for disaster management. National Academies Press. ISBN: 0309103401 / 0-309-10340-1
- 67. National Research Council (2010) New research directions for the national geospatial-intelligence agency. National Academies Press. ISBN: 0309158656 / 0-309-15865-6
- National Research Council (2010) Understanding the changing planet: Strategic directions for the geographical sciences. National Academies Press. ISBN: 9780309150750
- 69. New York Times (2009) IBM starts to build greener, 'Smarter' Planet in Iowa. http://goo.gl/BhGZu
- 70. New York Times (2010) Digital help for haiti. http://goo.gl/yYn66

- New York Times (2011) Justices say GPS tracker violated privacy rights. http://www.nytimes.com/2012/ 01/24/us/police-use-of-gps-is-ruled-unconstitutional.html
- Okolloh O. (2009) Ushahidi, or'testimony': Web 2.0 tools for crowdsourcing crisis information. Participatory Learning and Action 59(1):65–70
- 73. Open GIS Consortium Open GIS simple features for SQL. http://www.opengis.org
- 74. Parkinson BW, Spilker JJ (1996) Global positioning system: theory and applications (volume One), vol 1. Aiaa
- 75. Pickle LW, Szczur M, Lewis DR, Stinchcomb DG (2006) The crossroads of gis and health information: a workshop on developing a research agenda to improve cancer control. Int J Health Geogr 5(1):51
- Potter C, Klooster S, Steinbach M, Tan P, Kumar V, Shekhar S, Nemani R, Myneni R (2003) Global teleconnections of climate to terrestrial carbon flux. J Geophys Res Atmos (1984–2012) 108(D17)
- Rappaport SM (2011) Implications of the exposume for exposure science. J Expo Sci Environ Epidemiol 21(1):5–9
- 78. Ripley BD (2005) Spatial statistics, vol. 575. Wiley-Interscience
- 79. Row SJ (2010) Intellidrive: safer, smarter, greener. Public Roads 74(1)
- Samet H (2006) Foundations of Multidimensional and Metric Data Structures. The Morgan Kaufmann series in computer graphics. (ISBN 0123694469)
- 81. Schiller J, Voisard A (2004) Location-based services. Elsevier
- Schlieder C (2010) Digital heritage: semantic challenges of long-term preservation. Semantic Web 1(1-2):143–147
- 83. Shekhar S, Chawla S (2003) Spatial databases: a tour. Prentice Hall. (ISBN 013-017480-7)
- 84. Shekhar S, Feiner S, Aref WG Spatial computing: accomplishments, opportunities, and research needs
- 85. Shekhar S, Xiong H (2008) Encyclopedia of GIS. Springer, New York
- 86. Snow J (1855) On the mode of communication of cholera. John Churchill
- 87. Sobel D (2010) Longitude. Walker books. (ISBN 0802799671)
- 88. Thomas YF, Richardson D, Cheung I et al (2008) Geography and drug addiction. Springer
- 89. Times NY (2007) Left-hand-turn elimination. http://goo.gl/3bkPb
- Tobler WR (1970) A computer movie simulating urban growth in the detroit region. Econ Geogr:234– 240
- 91. (US) NSF (2010) Preparing the next generation of STEM innovators: Identifying and developing our nation's human capital. National Science Foundation
- 92. Waller D, Nadel L (2012) Handbook of spatial cognition. ERIC
- 93. Waze Mobile http://www.waze.com/
- 94. Wicker SB (2012) The loss of location privacy in the cellular age. Commun ACM 55(8):60-68
- 95. Wikipedia: Google goggles— wikipedia, the free encyclopedia (2012). http://en.wikipedia.org/w/index. php?title=Google_Goggles&oldid=507427910. Accessed 20 Aug 2012
- Yang K, Shekhar AH, Oliver D, Shekhar S (2013) Capacity-constrained network-voronoi diagram: a summary of results. In: Advances in spatial and temporal databases. Springer, pp 56–73
- Zhou X, Shekhar S, Ali RY (2014) Spatiotemporal change footprint pattern discovery: an interdisciplinary survey. Wiley Interdisc Rew Data Min Knowl Disc 4(1):1–23
- Zhu J, Fang X, Guo Z, Niu MH, Cao F, Yue S, Liu QY (2009) Ibm cloud computing powering a smarter planet. In: Cloud Computing. Springer, pp 621–625