ORIGINAL ARTICLE



Contrasting development trajectories for coastal Bangladesh to the end of century

Attila Nándor Lázár 1 D · Robert James Nicholls 2 · Jim William Hall 3 · Emily Jane Barbour 3,4 · Anisul Hague 5

Received: 22 December 2018 / Accepted: 23 June 2020 / Published online: 29 July 2020 © The Author(s) 2020

Abstract

Bangladesh is one of the most climate-sensitive countries globally, creating significant challenges for future development. Here we apply an integrated assessment model — Delta Dynamic Integrated Emulator Model ($\Delta DIEM$) — to the south-west coastal zone of Bangladesh to explore the outcomes of four contrasting and plausible development trajectories under different climate and socio-economic scenarios: (1) embankment rehabilitation; (2) build elevation via controlled sedimentation; (3) planned migration (managed retreat) and (4) 'do nothing' (unplanned migration and abandonment). Embankment rehabilitation reduces flood risk, but at a high economic cost and enhancing waterlogging. Planned and unplanned migration combined with limited infrastructure management and governance both result in significant abandonment. Building elevation through sedimentation has the potential for increased environmental and economic sustainability but raises equity issues. Poverty and inequality persist across all scenarios, and outmigration from the coastal zone continues, although the magnitude is sensitive to assumptions about sea-level rise, socio-economic development and development trajectory. Integrated assessment tools linking the environment, people and policy choices, such as the Δ DIEM used here, highlight the complex interactions occurring in a dynamic delta environment. Such analysis supports informed management, development and adaptation.

 $\textbf{Keywords} \ \ \text{Integrated assessment model} \cdot \text{Delta} \cdot \text{Policy options} \cdot \text{Development trajectories} \cdot \text{Human wellbeing} \cdot \text{Coastal adaptation}$

Introduction

Deltas are complex systems with strong, dynamic interactions between natural and human processes requiring careful management and governance (Welch et al. 2017). They face severe multiple pressures, including reduced sediment supply due to upstream dams, subsiding land due to the embankment and/or groundwater withdrawal (Adnan et al. 2019; Syvitski

This article is part of the Topical Collection on Sustainability of social-ecological systems

Electronic supplementary material The online version of this article (https://doi.org/10.1007/s10113-020-01681-y) contains supplementary material, which is available to authorized users.

Attila Nándor Lázár a.lazar@soton.ac.uk

Robert James Nicholls robert.nicholls@uea.ac.uk

Jim William Hall jim.hall@eci.ox.ac.uk

Emily Jane Barbour Emily.Barbour@csiro.au

Anisul Haque anisul.buet@gmail.com

- Geography and Environmental Science, University of Southampton, University Road Southampton SO17 1BJ UK
- ² Tyndall Centre for Climate Change Research, University of East Anglia, Norwich NR4 7TJ UK
- Geography and the Environment, University of Oxford, Oxford UK
- 4 CSIRO Land and Water, Canberra Australia
- Sangladesh University of Engineering and Technology, Dhaka Bangladesh



et al. 2009), waterlogging, salinization (Bernier et al. 2016), flooding, cyclones, climate change and sea-level rise (SLR). These chronic and acute processes directly influence the livelihood potential and the wellbeing of delta populations and vice versa (Adnan et al. 2020). It is essential that delta development considers these processes and their interaction to minimize unintended and unexpected consequences.

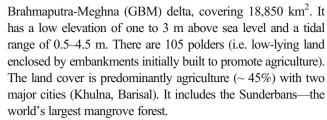
The Ganges-Brahmaputra-Meghna delta, which forms most of Bangladesh's coastal region, is home to over 35 million people of whom more than 30% are poor (BBS 2011). The present and future evolution of the delta is a consequence of complex bio-physical and socio-economic interactions (Nicholls et al. 2018). While existing plans and policies consider multiple social-environmental processes using a combination of modelling studies and expert elicitation, for example the recently developed Bangladesh Delta Plan 2100 (BDP 2018), scientific understanding of the processes driving the delta's evolution and current capacity to examine complex interactions and trajectories remains fundamentally limited. There are profound uncertainties about future drivers, including SLR, land use change as a result of adaption to climate risks and about the links and effects of infrastructural and institutional interventions (Conway and Schipper 2011; Francesch-Huidobro et al. 2017). Thus, we regard the delta's future evolution to be a consequence of exogenous climatic and socio-economic factors, which we explore with climate scenarios and socioeconomic scenarios, respectively. In addition, we wish to explore the implications of policy responses in order to inform adaptation policy and implementation (cf. Kebede et al. 2018).

Four distinct and stylized development trajectories appear possible in coastal Bangladesh: (1) embankment rehabilitation (imitate the Netherlands); (2) controlled sedimentation (build elevation—Tidal River Management, TRM); (3) planned migration (managed retreat) and (4) 'do nothing'.

This paper aims to analyse the implications of these four development trajectories for coastal Bangladesh assuming they persist to 2100. Integrated assessment of the main system elements, characteristics and interaction provides a framework for such analysis (Anderies et al. 2007; Daw et al. 2016; Seijger et al. 2017). Here we improve and apply an integrated model of coastal Bangladesh (Lázár et al. 2017; Lazar et al. 2015; Lázár et al. 2018; Payo et al. 2017) to achieve the aim. According to our knowledge, such an integrated, transitional and process-based exploration of plausible long-term trajectories of the coastal zone of Bangladesh has not been done. In particular, the paper goes beyond a traditional scenario assessment and assesses outcomes across the range of possible long-term policy options in deltas.

Study area description

The study area (Figure S1) is located in the tidal-influenced south-west coastal zone of Bangladesh, within the Ganges-



The total population of the study area is 14 million people with a population density of 750 person/km² (BBS et al. 2012). Mixed livelihoods are widespread (70% of population), where the dominant income comes from off-farm occupations such as small business enterprise and small-scale manufacturing (Adams et al. 2016b). Although agriculture only contributes 12% to the delta GDP (Arto et al. 2020), it is the biggest employment sector (85% of the population), though most households (56%) are practically landless (BBS 2014). Rice is the staple food (Wright et al. 2012). Significant rural to urban (mainly Dhaka) migration is occurring across the delta, reflecting multiple economic, livelihood and environmental factors (Safra de Campos et al. 2020).

Bangladesh has a rapid GDP growth of 7.3% (World Bank 2020). However, 21% of the coastal rural population is below the 'Cost of Basic Needs' poverty line and food expenditure is nearly 60% of total household expenditure (BBS 1991), thus accumulating savings is unlikely. Furthermore, income distribution is extremely uneven: 5713 BDT/month for the landless and 29,673 BDT/month for large landowners (3+ hectares), with an income inequality of 43.1%.

The study area experiences multiple stresses including cyclones and surges, SLR, land subsidence, river erosion, monsoonal flooding (June to September), drought (November to March) and salinization (Nicholls et al. 2018). Intense floods, such as in 2004 affecting 58,000 km² and resulting in 3.3% of GDP losses (Mechler and Bouwer 2015), occur once per decade on average, but monsoon and cyclone flooding occur almost annually. Based on historical data (Alam and Dominey-Howes 2015), strong cyclones (140+ km/h wind, 4.6-6.1 m surge, e.g. SIDR in 2007) occur 0.8 times per decade, while weaker cyclones (80-140 km/h wind, 0.61-4.4 m surge, e.g. AILA in 2009) occur 4.2 times per decade. Cyclones cause wind damage and coastal floods damaging crops, housing and infrastructure, risk lives and salinize soils (Lumbroso et al. 2017; Younus 2017). For example, SIDR damaged ca. 1 million ha crops and killed about 1.8 million livestock in 2007. At the household level, the average losses due to cyclones (loss of earnings, house/crop/asset damage, healthcare cost) vary between 64,000 and 97,000 BDT (Paul and Routray 2010). Relative SLR presently averages 6 to 7 mm/year exacerbating coastal flooding, waterlogging and salinization (Becker et al. 2020; Brown and Nicholls 2015). Polders can increase tidal range via changes in tidal propagation (Pethick and Orford 2013). Saline soils have expanded at 58.75 km²/year between 1970 and 2009 and waterlogged areas increased by 25 km²/year between 1980 and 2014 (Roy et al. 2017).



Methods

The Delta Dynamic Integrated Emulator Model

The Delta Dynamic Integrated Emulator Model (Δ DIEM, Fig. 1) is a trans-disciplinary quantitative modelling tool developed to analyse integrated problems in delta environments (Lázár et al. 2018; Nicholls et al. 2016). The Δ DIEM couples environmental change, associated livelihoods, wellbeing and poverty in a model framework considering plausible assumptions of climate-, environmental- and socio-economic changes and governance. The spatial resolution of the Δ DIEM is the 'Union', the lowest administrative unit in Bangladesh covering $\sim 26 \text{km}^2$ area (range 2.5–98 km²) with 21,000 people (range 5000–65,000), balancing the representation of spatial diversity and population behaviour and characteristics in the Δ DIEM. The temporal resolution is daily for the bio-physical aspects and monthly for the socio-economic calculations.

The principles of the integrated model development were to (i) capture all-important system elements of coastal Bangladesh, (ii) utilize detailed process-based models in the background studies, (iii) integrate these models on the same platform, (iv) emulate physics-based models for rapid simulation, (v) conduct calculations at the highest spatial/temporal resolution possible and (vi) use harmonized, integrated scenarios. Detailed physics-based models included flooding (Delft-3D), channel salinity (FVCOM) and groundwater, including salinity (MODFLOW-SEAWAT) which were represented as spatial statistical emulators to effectively couple them within the Δ DIEM (Payo et al. 2017). Soil, salinity and crop productivity processes were represented with

coupled process-based calculations including root zone soil water and salinity balance calculations, allowing estimates of agricultural and aquaculture yields with the improved FAO CROPWAT model (Lazar et al. 2015; Payo et al. 2017). Wellbeing was estimated using an agent-based-type model following the trajectories of 36 household archetypes (Table S1). Archetypes are based on qualitative and seasonal quantitative surveys of 1586 households considering their seasonal livelihood combinations and land size (Adams and Adger 2016; Adams et al. 2016a). A coping-strategy optimization routine balances incomes, expenditures, assets and savings to approximate the affordable expenditure of the archetypes (Lázár et al. 2017). The main limitations of the Δ DIEM concern the livelihoods: landholdings are equiproportionally distributed based on aggregate demographics and land cover changes in a union; there is no household adaptation beyond coping; households react but do not make long-term predictions; service and manufacturing household incomes are input scenarios. In this application, new modules were introduced to enable stylized TRM and migration simulations (see the next section). Submodules of the Δ DIEM are set up, parametrized and tested against observations first in isolation, which is then refined when all components are coupled in the integrated framework. All calculations are coded in Matlab (R2017a, Lázár et al. 2019; MathWorks 2017).

Results of the extensive model testing and validation are reported in the above publications and summarized here briefly (see also Figures S12-S13). There is a good agreement between the results of the hydrological emulators and the high-fidelity models. Larger errors occur at the lower values and smaller errors occur at the higher values that are

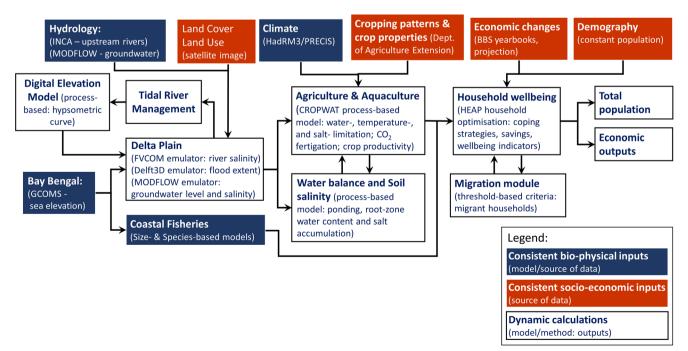


Fig. 1 Schematic overview of the Delta Dynamic Integrated Emulator Model (Δ DIEM)




hydrologically most important. The root mean square error (RMSE), for example for inundation depth, 0.012-0.13 m; river salinity, 1.36 ppt and river elevation, 0.35 m. Crop simulations were compared with district and sub-district observations and the fit was good both spatially and temporally (2000-2010 period). The RMSE for crop yield was between 2.3 and 11.9% in 2010 for Aman, Aus and Boro rice varieties, chilli and grass pea. Wheat and potato were less well simulated (RMSE 22-70%) but account for less than 10% of the total agriculture area (rice 95% area in 2010). The simulated household income and expenditures are used to approximate dimensions of wellbeing (calorie intake, protein intake, GINI coefficient and 1.90 USD/capita/day headcount). These followed the observed temporal patterns and magnitudes well. Errors were not quantified because the observations were only available at regional and national scales. A comparison of model outputs with literature evidence is done in the 'Discussion' section. In terms of sensitivity to input parameters, this varies across the different output parameters with no single dominant driver. All inputs have potential but distinct effects on the outputs and the interaction of simulated elements define the resulting delta characteristics (Table S8). Hence, the Δ DIEM seems well suited to the analysis proposed. The current study used the calibrated model to compare environmental and socio-economic pathways.

Scenario descriptions

The Bangladesh Delta Plan 2100 (BDP2100) is a major policy initiative to enable socio-economic development under transboundary water sharing and an uncertain future (BDP 2018). BDP2100 uses a consistent macro-economic framework containing decoupled macro-economic, employment, poverty and environment models. BDP2100 tests four plausible future scenarios: productive ('market-driven delta': moderate water conditions, diversified economy), resilient ('dynamic delta': extreme water conditions, diversified economy), moderate ('delta under pressure': moderate water conditions, traditional economy) and active ('basic needs first': extreme water conditions, traditional economy). Water conditions consider trans-boundary water sharing and climate change and assume 60-125 cm SLR by 2100, 2-4 °C temperature increase, 15-40% increase in monsoon rain, – 20–0% change in dry season precipitation and 5-10% increase in cyclone intensity. BDP2100 assumes less frequent but more intense cyclones would decrease the real GDP by 45% by 2050 in the coastal zone. These snapshot scenarios cannot be used for this Δ DIEM application because the Δ DIEM requires continuous time series and more detailed scenarios (e.g. agriculture practices). Furthermore, losses and production are simulation based within the Δ DIEM, rather than an assumption based.

In this paper, we seek to extend previous scenario exercises for the coastal zone in Bangladesh by analysing four distinct,



The socio-economic assumptions are based on the less and more sustainable scenarios developed in the ESPA Deltas project (Nicholls et al. 2018). The only exception is population change, where a constant population of 14 million people (13 million rural population) is assumed, and only environment-induced migration can change the total population (i.e. no net births/deaths). This illustrates the impact of policy strategies on migration across development trajectories. Low/high developments are distinguished by assuming differing economic growth, crop varieties and land use (Table 1).

We simulate four contrasting development trajectories (Table S2) within the above four contextual futures (Table 1) from 2020 to 2098. This enables the sampling of the deeply uncertain futures and providing insights into long-term benefits and disbenefits. The four development trajectories are:

- Protect by embankment rehabilitation (imitate the Netherlands): large investments enhancing and maintaining flood embankments and drainage systems, plus water pumping ensures that waterlogging never happens.
- (2) Do nothing (unmanaged retreat): practically no investment in protection or adaptation to SLR in the coastal zone. It provides a baseline assessment of the potential impacts of climate change in the absence of action.
- (3) Managed retreat (reactive relocation): emphasis upon relocation of coastal communities to prevent the loss of life and exposure to hazard or loss of livelihood.
- (4) Build elevation through controlled sedimentation (Tidal River Management, TRM): working with natural processes to deposit sediment in polders (e.g. Amir et al. 2013). Here, the maximum benefit of TRM is explored by implementing it in all polders simultaneously. Farm-



 Table 1
 Contextual scenario assumptions (by 2050/by 2100)

Bio-physical assumptions

	Low sea-level rise scenario	High sea-level rise scenario
Sea-level rise (SLR)	26 cm/54 cm	61 cm/148 cm
Subsidence (uniform)	2.5 mm/year	
Air temperature	2.5°C/3.7°C	
Total annual rainfall	21%/15%	
Total monsoon rain	- 1 4 %/- 11%	
Total dry season rainfall	- 16%/ + 9%	
Maximum river discharge	18%/31%	
Socio-economic assumptions		
	Low development scenario	High development scenario
Total population	Constant 14 million (reduced by simulated outmigration, as appropriate)	
Migration	Based on household level decisions (see text for details)	
Off-farm sector growth	55%	226%
Farm sector growth	0%	113%
Crop varieties	Traditional (i.e., local) varieties No increase in yield No increase in salinity tolerance	Improved crop varieties Yield potential: (i) dry rice (Boro): 0%/+ 15%; (ii) wet rice: + 25%/+ 40% Salinity tolerance of rice: 13 dSm ⁻¹ /15 dSm ⁻¹
Land use (see Table S1 for 2050 in SI; beyond 2050 no change assumed)	Less sustainable	More sustainable
Embankments	Maintained at existing height	

based households receive some compensation during TRM years.

Migration is a complex phenomenon driven by processes from the global to individual scale (Black et al. 2011; Castles 2013; Czaika and De Haas 2014; De Haas 2010) and thus is difficult to predict. Migration decisions are made on the basis of material factors such as income and visa requirements, nonmaterial factors such as place attachment (Adams 2016), aspirations (Carling and Collins 2018; Wiederkehr et al. 2019) and tolerance of risk (Hauer et al. 2020). As such, establishing, and being able to generalize absolute thresholds at which a person will migrate, is not presently possible (Adams and Kay 2019; McLeman 2017). Simplified, stylized migration assumptions in models can however provide useful comparative insights, and thus, we only consider economic and environmental push factors and remove financial, network, cultural or family barriers to migration. Informed by the existing literature on the impacts of chronic and acute environmental change and locally specific knowledge of coping strategies (Adger et al. 2018; Lázár et al. 2017), in this application, a household is identified as susceptible to migration and removed from the study area, when any of the following thresholds are exceeded:

(i) The household can only afford to pay its food expenses and nothing else for 24 months (compromised quality of life);

- (ii) The rice yield gap is greater than 75% (compared with potential yield) for four consecutive years (slow onset hazards); or
- (iii) The household is farm based and 75% or more of its total income is lost due to a flood/storm surge event more than four times per decade (reoccurring fast onset hazards).

Flooding alone does not consistently increase mobility (Gray and Bilsborrow 2013). But, there is consistent evidence that agro-climatic conditions and crop failures have an important role in urbanization and rural mobility (Chen and Mueller 2018; Gray and Mueller 2012; Henderson et al. 2017) and repeated stress over a longer period has the potential to trigger migration (Kartiki 2011; Mallick and Vogt 2014). Furthermore, a universally common motivation for migration is increasing living standards through better work and/or remittance inflows (Liu 1975; Lokshin et al. 2010).

Finally, we constrain the migration decision to ensure a parsimonious model. While recognizing that migration generally involves the movement of one household member resulting in a remittance economy (Call et al. 2017), in this analysis, the entire household migrates. This eliminates the need to consider intra-household decision-making, remittances and the receiving area. This is a partial representation of reality—most migrants go to the capital



(Dhaka, outside the study area), but some people do migrate to the regional centre (Khulna, inside the study area) (Safra de Campos et al. 2020). Finally, the land size of remaining farming households does not increase because those who migrate hold onto land assets as a financial safety net (Toufique and Turton 2002). Hazard-prone and unproductive lands are unlikely to attract farmers or investors.

Results

Flood inundation

The north-west and south-east parts of the study area are protected by embankments; thus, compared with other policy trajectories, polder enhancement significantly reduces flooding under the 'protect' trajectory, although flooding increases by 87 km² and 179 km² in the high SLR assumption in 2050 and 2100, respectively (Fig. 2 and Figure S2 in the Supplementary document). On the other hand, the north-east areas are largely unprotected, and hence, flooding remains unchanged with the elevation of existing embankments. In cyclone years, the enhanced (+ 3 m) polders provide sufficient protection against the storm surges.

Existing dike heights ('build elevation' and 'reactive relocation') are also sufficient against normal fluvial flooding, but breaching can occur during cyclone events (see 2050 on the figures). Polder deterioration ('unmanaged retreat') on the other hand would result in large-scale flooding even by midcentury (2050/2098: + 181%/+ 153% and + 168%/+ 162% area compared with 'protect' in low and high SLR). An interesting pattern is shown on the 'unmanaged retreat' inundation maps. Under the low SLR scenario, the flood extent in 2050 and 2098 is similar except for a slightly larger inundation extent (Fig. 2). Under high SLR, however, the spatial pattern changes (Figure S2). Bhola Island (the big island in the east) becomes inundated relieving the adjacent lands from flooding, and many Khulna division unions (north of the Sunderbans) become inundated by 2098. The scattered unions with large inundations under 'reactive relocation' are abandoned with no population. Finally, the 'build elevation' flood maps show the benefit of higher ground elevation: the inundation extent is the same as under 'protect' (-1% and +22% in 2098, under low and high SLR).

The peaks on the daily flooded area time series (Figures S3a,b) correspond to the reoccurring cyclones every 5 years. High levels of protection ('protect') are efficient even under high SLR with marginal flooding, but significant non-protected areas are still annually flooded. TRM effectively reduces both the flood peaks and the extent of flooding. The importance of coastal infrastructure repair time is also apparent in 'unmanaged retreat' trajectory: the 60-month repair time

makes flooding almost permanent. High SLR causes somewhat larger flood events throughout the simulations. The flooded area gradually increases over time under all trajectories but grows less rapidly after 2080 indicating that the total inundation area relates more to fluvial flooding than SLR.

Waterlogging and pumping requirement

Waterlogging is prolonged inundation of land, often caused by localized rainfall, which cannot drain out of the polder due to elevated water levels in the river channels outside the polder. In the case of Bangladesh, waterlogging is defined as 6 months of ponding water.

The 'protect' trajectory assumes pumping that eliminates all drainage reductions and the unions are never waterlogged (Figure S4a). Non-protected areas require significantly more pumping under this trajectory (Figures S5a,b), with infrequent extremes in a few unions (> 500 mm/day). High SLR increases the mean annual pumping requirement by 45% (mainly non-protected areas) by 2100.

The other development trajectories do not consider pumping. The 'build elevation' trajectory results in significantly better drainage characteristics. The number of 'never waterlogged' unions more than doubles compared to 'unmanaged retreat' and 'reactive relocation'. However, moderately rising sea levels gradually increase the incidence of water ponding and drainage reduction. 'Unmanaged retreat' and 'reactive relocation' show similar drainage reduction patters because land height is not modified and the only difference is the extent of the flooded area due to embankment maintenance assumptions. In both cases, the severely waterlogged areas continuously increase, though, beyond 2080, this becomes dramatic under 'unmanaged retreat'. Only 'reactive relocation' results in union abandonment under the low SLR scenarios.

Under high SLR conditions (Figure S4b), the waterlogged and abandoned unions more than doubled, though the simulated patterns are the same. But, for 'unmanaged retreat', the deteriorating polders result in changing waterlogging patterns beyond 2050 and some unions become abandoned (Figure S2b).

Soil salinization and rice production

The study area is dominated by two extremes during the dry season, under low SLR (Figure S6a and S7a). A significant portion has very low salinities (0–4 dSm⁻¹), and another significant portion is very saline (16+ dSm⁻¹). This pattern is different from the annual mean soil salinity results (not shown), where the lowest salinity class is most extensive and the very saline class is least extensive (hyperbolic pattern). Thus, some areas experience significant annual variation in salinity with increases in the dry season and monsoon leaching in the wet season. Protected areas are more saline



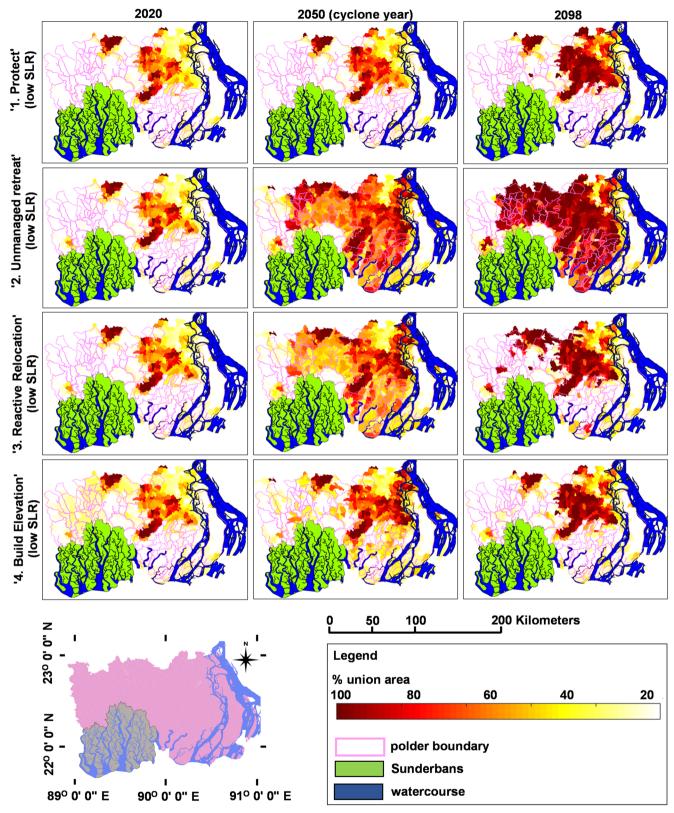


Fig. 2 Maximum union inundation area (percent) in three-time slices under low sea-level rise trajectories

than non-protected areas because more frequent freshwater flooding enhances the flushing of salt. For example, in Figure S6a, the protected 'very high' salinity areas increase under 'protect' but decreases under 'unmanaged retreat'. This indicates the importance of land-river connectivity that is disrupted by the dikes.



The Δ DIEM calculates water content and soil salinity as the balance of inputs (precipitation, floods, irrigation, capillary rise) and reductions (evapotranspiration, surface runoff, deep percolation) (Payo et al. 2017). Protected lands experience much less flooding in the 'protect' trajectory than in the other policy strategies (Figures S3a,b), yet, the soil salinity levels are similar indicating that the main source of salinity is not flooding and is either due to capillary rise (i.e. groundwater) or irrigation (i.e. farm management). The groundwater processes are the same under all development trajectories, so soil salinity is defined by agriculture practices. The 'more development' scenario grows more rice during the dry season than the 'less development' scenario. Rice uses a large amount of irrigation water (nursery and development stages) that pushes down the water table and salt from the topsoil into deeper layers, thus reducing the salt content of the root zone if the irrigation water has low salinities.

There is about a 2 million tons difference in annual rice production between the low and high development scenarios in the 2020s, and this increases to ca. 8 million tons per year difference at the end of century (Table S4). This difference reflects assumed higher yields and more salt-tolerant crop varieties under 'high development'. Furthermore, the low development scenarios are more sensitive to policy directions (i.e. significant separation of results) than the high development scenarios. As expected, the worst simulated future is the 'high SLR-low development' scenario, whereas the best future is the 'low SLR-high development' scenario. Development trajectories also influence success rates. In the case of the low

development scenarios, the 'protect' and 'build elevation' trajectories are the most successful strategies (Fig. 3). 'Protect' constantly outperforms 'build elevation', but 'build elevation' leads to more stable rice production. The deviation between these policy strategies amplifies beyond 2050 under high SLR, due to the more efficient protection against flood damage. 'Reactive relocation' does not offer any benefit for agriculture, and 'unmanaged retreat' is disastrous with a 300,000 tons of rice deficit (~ 350 million BDT = ~ 4 million USD) compared with the baseline simulation. Under the 'high development' scenarios, with the exception of 'build elevation', all policy trajectories are worse than the baseline (up to -6%under low SLR, up to – 20% under high SLR). Even 'protect' is ineffective under these conditions, due to the increase in high soil salinity impacted areas (see 'high' + 'very high' categories in Fig S6-7). Thus, the 'build elevation' trajectory offers the best possible outcome for agriculture under the tested futures.

Migration, income and inequality

The total population of the study area falls under all development trajectories (Figure S8). Susceptible outmigration is highest for the 'high SLR-low development' and smallest for the 'low SLR-high development' scenarios. SLR accelerates forced outmigration, whereas 'protect' and 'build elevation' strategies reduce it. The 'reactive relocation' trajectory always has more outmigration because entire communities are relocated. Migration is universal, not region specific, though

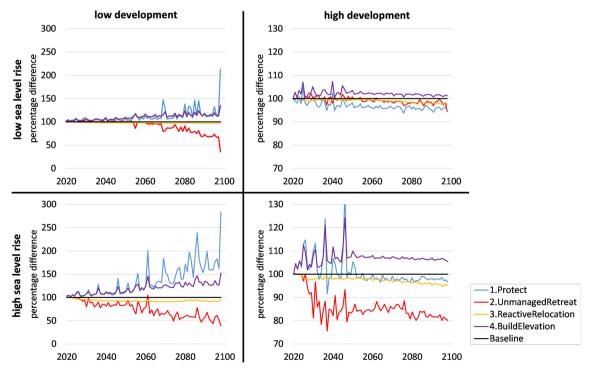


Fig. 3 Total rice produced (tons) under the development trajectories (difference compared with specific contextual scenario)



areas along with the Lower Meghna and North of Khulna district are more vulnerable. In general, the poorest simulated households leave first (due to low expenditure levels), followed by a second wave of forced migrants when farm-based livelihoods become increasingly unsustainable after 2060 (due to environmental change).

Household income consists of natural resources and 'off-farm' (e.g. manufacturing) components. (N.B. 'off-farm' live-lihood incomes are based on extrapolated observations). Simulated total household income levels (Figure S10) increase similarly across the four development trajectories (except 'high SLR, low economic growth'-'unmanaged retreat'). The rate of increase is defined primarily by the development trajectory and secondarily by the SLR scenario. The mean simulated income significantly increases after 2050 accelerated by both market price increases and improved crop properties reiterating the importance of R&D and market management.

Inequality is measured with the GINI coefficient that scales from 0 to 100, where 0 means everyone has an equal amount of income and 100 means a single household receives everything. Income inequality has high inter-annual variability, but when the decadal means are assessed (Figure S9), inequality is worse under the high economic growth scenarios (+ 35–45%). The majority of the population is getting better off, but the poorest is left behind. On the other hand, the income gap narrows in the low development scenarios.

The 'protect' trajectory under the low economic development scenarios reduces inequality because the off-farm sector growth is not significantly higher than the farm sector growth (rice is protected from flood damage); thus, the different household archetypes are not separated greatly. 'Reactive relocation' has a similar inequality trend due to the continuous relocation of the most vulnerable communities resulting in a more resilient, better-off population. The 'build elevation' trajectory has the highest inequalities because farmers living outside the polders do not benefit from the intervention.

The high development scenarios are different. In all trajectories (except 'reactive relocation'), inequality increases up to mid-century and then stabilizes or decreases because the assumed continuous growth in the off-farm sector exceeds greatly the growth of the farm sector which counteracts that negative effect of environmental change after 2050. 'Reactive relocation' is different, where inequality decreases due to the relocation of the most vulnerable (entire) communities. Under high SLR, however, inequality stagnates because, in areas where relocation is not simulated, the income gap significantly widens due to environmental stress.

Comparison of development trajectories

This section presents the robustness of development trajectories at mid- and end-century. Overall, no significant change

can be expected by 2050 (Figure S11), although the population susceptible to migration increases, and poverty rate changes can be positive or negative depending on the plausible future. By the end of century (Fig. 4), migration and flooding impacts are projected to intensify. Inequality and poverty rates are very uncertain. Below, we assess the performance of the development trajectories.

The 'protect' trajectory has multiple benefits. It reduces the agriculture losses under the low development scenarios, maintains or reduces the number of people flooded and reduces the outmigration rates. Although mean income levels increase in all cases and general wellbeing maintained or increased, inequality depends on economic development and level of environmental stress. However, this policy intervention is costly (Table S6). The 5000-km-long embankments of the study area would require an initial 1000–2000 billion BDT investment to raise the embankments, plus about 80 billion BDT to maintain the embankments between 2020 and 2100 (unit costs based on Jonkman et al. 2013). This trajectory provides + 200 and + 1800 billion BDT agriculture produce compared with contextual scenario (cumulative value to end-century) under low and high development.

The opposite trajectory is if the coastal defences are not maintained ('unmanaged retreat'). The total cumulative agriculture value would sharply fall under the low development scenarios (between – 140 and – 2700 billion BDT), but the negative environmental impacts can to some extent be ameliorated by coping strategies such as better crop varieties (i.e. high development scenarios). In all cases, significant outmigration can be expected and flood impact increases. The current inequality level is likely to be maintained, but poverty rates can increase or decrease depending on economic development. We note that the analysis is partial as the fate of the migrants outside of the study area is not considered.

The 'reactive relocation' trajectory has mixed benefits. The number of people susceptible to migration is expected to significantly increase under extreme environmental or economic conditions. Dikes maintain agriculture productivity, but the total agriculture produce is reduced due to outmigration and relocation, potentially causing food supply issues for the cities. For the same reasons, however, the mean income increases, inequality decreases resulting in a better off, more resilient and equal population, but poverty rates can still increase. The large-scale relocation program, however, could be very costly (458–1194 billion BDT—Table S6) (unit cost based on Hino et al. 2017). As with unmanaged retreat, the analysis is partial.

The 'build elevation' trajectory is most promising. It ensures a steady farm production above the contextual scenario, thus maintaining rural natural resource-based livelihoods. However, due to environmental change, the overall production value will likely decrease if crop varieties and economic conditions are not improved. Flood and waterlogging damage



93 Page 10 of 14 Reg Environ Change (2020) 20: 93

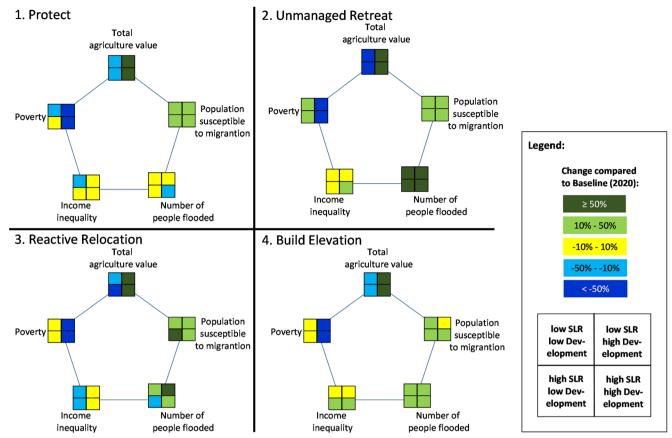


Fig. 4 Overview of changes (2020–2098) in key outputs under all climate and development scenarios and development trajectories (SLR: sea-level rise)

are reduced, susceptible outmigration rates are low and poverty rates are likely to fall. But the number of people flooded and inequality still slightly increase because only farmers living inside the polders benefit from the intervention. The cost of this development trajectory is the lowest totalling of ca. 219 billion BDT that also includes the 80 billion BDT embankment maintenance cost and the assumed 1000 BDTha⁻¹ year⁻¹ compensation (Table S6).

In summary, 'protect' gives the most benefits, but it is costly and locks the system into dependence on defences and associated problems (drainage, salinization, inequality) irrespective of the rate of SLR. 'Reactive relocation' has benefits but is costly and socially difficult to implement. It transfers 'inequality' elsewhere where lives and livelihoods have to be rebuilt. 'Build elevation' promises a sustainable, more natural river-sea-land interaction in coastal Bangladesh at a reasonable cost.

Discussion

The aim of this paper was to investigate the likely implications of stylized consistent development trajectories on coastal Bangladesh under uncertain climate and socioeconomics. The $\Delta DIEM$ is designed to analyse the

human-natural system dynamics and to inform policy at the scale of analysis. We used stylized policy strategies without spatial/temporal optimization of the strategies. These provide important insights but should not be used directly in planning.

The bio-physical model results are in broad agreement with published literature (Table S7). Simulated flood extent agrees well with other studies (CCC 2009a; CCC 2009b; Mohal and Hossain 2007; WARPO 2005). Soil salinity results are comparable for 2020 with SRDI (2012), but other studies suggest twice as much future soil salinization (Dasgupta et al. 2015; Mohal and Hossain 2007). The monsoon representation and the integrated, process-based soil salinity calculation of the Δ DIEM might cause this discrepancy. Rice production for 2020 is in good agreement with the 2012 agriculture statistics (BBS 2012).

The current 166 million population of Bangladesh is expected to increase to 200 million by 2050 and subsequently decline to 170 million by 2100 (UN 2015). Our study area is a marginal area, where outmigration (mostly to Dhaka) is significant. Approximately 30% of coastal households today have migrant members and 50% of these migrants left the coastal zone (unpublished dataset, DECCMA project, www.deccma.com). Our results suggest that 12–58% of the population are susceptible to migration.



Most coastal households have a mixed farm and off-farm livelihoods, and the simulated income levels steadily rise across all scenarios. (N.B. Δ DIEM only calculates agriculture and fisheries income variations, and off-farm incomes are projections.) Our trend is consistent with the observed 5-yearly increase (50-60%) of household income (BBS 2011). Income however is a poor indicator of welfare. In 2010, consumption was 97% of total income in Khulna and 107% in Barisal divisions (BBS 2011). Our results show comparable levels. The Government of Bangladesh aims to eradicate most poverty by 2033 and completely by 2050 (BDP 2018). The latest reported (2016) \$1.9/capita/day headcount poverty indicator of Bangladesh is 14.8% (World Bank 2017). We estimate that the simulated 44% (consumption-based) poverty rate in 2020 could be reduced to about 24% by 2050 and 7% by 2100 under the most optimistic scenarios but can also increase to 70% under scenarios of environmental stress and a poor economy. Our 2020 poverty rate is much higher than the World Bank's revised, national figure, but this is thought to be realistic, as the Δ DIEM only simulates the rural population of the marginal coastal zone.

The policy trajectory evaluation indicated that 'protect' and 'build elevation' strategies are the most robust options, but both raise issues. Embankments prevent sedimentation and result in subsidence due to sediment compaction and potentially groundwater abstraction (Syvitski et al. 2009). Auerbach et al. (2015) reported that coastal Bangladesh has lost 1–1.5-m land elevation within the polders since the 1960s. Embankments also cause a loss of soil fertility unless replenished by fertilizer application. To ensure long-term geomorphic and ecological sustainability in the presence of embankments, small-scale controlled flooding and sedimentation (i.e. TRM) are being applied in Bangladesh. Even though TRM provides long-term benefits reducing flooding and waterlogging, without addressing institutional limitations and compensation, many communities are reluctant to agree (Gain et al. 2017). TRM is not applicable everywhere and sediment supply is reducing in the GBM delta (Dunn et al. 2019; Rahman et al. 2018). It is noteworthy that while the Bangladesh Delta Plan 2100 supports TRM as a concept, it contains no specific further TRM projects beyond the current portfolio (Nicholls et al. 2020). Despite the difficulties outlined here, these results suggest more urgency could provide benefits. New embankments would not benefit the poorest as the increase in land value would encourage investors to push the marginalized off their land causing social disparities. The combination of these two policy strategies would enable sustainable farming, good economic return and economic sustainability. Furthermore, detailed analysis is recommended to assess their benefits and if the side effects could be mitigated with other means. Other promising land use strategies such as agriculture to aquaculture conversion might also be considered, but environmental, wellbeing,

gender and inequality trade-offs remain (Gurung et al. 2016; Paul and Vogl 2011; Sohel and Ullah 2012).

The results clearly show that climate and environmental change are important, but not as important as the socioeconomic development and coastal management policy in Bangladesh. Continuous adaptation through research and technologies can overcome many of the adverse effects of climate change on natural resource-based livelihoods. Offfarm sectors are also dominant income sources in coastal Bangladesh and their significance will increase as environmental pressure increases. Thus, a healthy off-farm economy is fundamental in future development.

The GBM delta is highly dynamic, highly modified and highly populated. Representation of processes and feedbacks such as complex system is a major challenge. Model developers always face a trade-off between comprehensiveness, process detail and data requirements. The ΔDIEM is no different with many current limitations. Field and modelling studies are especially needed to better understand the link between economy, institutions, demography and environmental change, and household adaptations.

Delta management today is moving towards a more holistic, adaptive management approach (Seijger et al. 2017; Zevenbergen et al. 2018). Indeed, the Bangladesh Delta Plan 2100 (BDP 2018) designs long-term 'living plans' that will be regularly updated with new evidence. Currently, it is based on extensive bio-physical modelling but lacks the dynamic capturing of the human-nature interaction. The Δ DIEM method is a first-level approximation of this complexity providing high-level insights by simulating the impact of environmental, socio-economic and policy changes on the welfare of the coastal population of Bangladesh. By providing new perspectives on delta futures, it serves a fundamental and growing need in delta planning.

Conclusion

In this paper, we extended the $\Delta DIEM$ integrated model with new tidal river management and migration modules and explored the long-term effects of stylized policy choices on development trajectories in coastal Bangladesh. The results indicate that significant changes in flooding and productivity are only expected to occur after 2060. The level of change is strongly dependent on the selected scenario. Significant outmigration and the persistence of poverty are expected under all scenarios. With good management approaches (protection or building elevation), the coastal zone can remain habitable and agriculturally productive until 2100 at least. The 'build elevation' trajectory raises equity questions — a compensation mechanism is needed to address the short-term losses due to temporary flooding, but it holds the potential



93 Page 12 of 14 Reg Environ Change (2020) 20: 93

for a more sustainable coastal zone (geomorphic and livelihood) in Bangladesh. The economic benefits of maintaining the existing embankments are demonstrated, but the side effects are also highlighted. The ΔDIEM integrated approach captures the complexity of the human-natural system and provides new perspectives and insights on delta futures that are essential to support robust delta planning of the twenty-first century.

Acknowledgement The authors are grateful to Helen Adams (King's College London) for her advice on migration.

Funding information This study (R34819/CN025) was funded from the DFID supported REACH programme (Aries Code 201880). However, the views expressed and information contained in it are not necessarily those of or endorsed by DFID, which can accept no responsibility for such views or information or for any reliance placed on them.

The $\Delta DIEM$ model was developed in the 'Assessing Health, Livelihoods, Ecosystem Services and Poverty Alleviation in Populous Deltas' (NE-J002755-1)' project, funded by the Ecosystem Services for Poverty Alleviation (ESPA) programme.

Open Access This article is licensed under a Creative Commons Attribution 4.0 International License, which permits use, sharing, adaptation, distribution and reproduction in any medium or format, as long as you give appropriate credit to the original author(s) and the source, provide a link to the Creative Commons licence, and indicate if changes were made. The images or other third party material in this article are included in the article's Creative Commons licence, unless indicated otherwise in a credit line to the material. If material is not included in the article's Creative Commons licence and your intended use is not permitted by statutory regulation or exceeds the permitted use, you will need to obtain permission directly from the copyright holder. To view a copy of this licence, visit http://creativecommons.org/licenses/by/4.0/.

References

- Adams H (2016) Why populations persist: mobility, place attachment and climate change. Popul Environ 37:429–448. https://doi.org/10.1007/s11111-015-0246-3a
- Adams H, Adger WN (2016) Mechanisms and dynamics of well being ecosystem service links in the southwest coastal zone of Bangladesh. [data collection]. UK data service ReShare. https:// doi.org/10.5255/UKDA-SN-852356
- Adams H, Adger WN, Ahmad S, Ahmed A, Begum A, Lázár AN, Matthews Z, Rahman MM, Streatfield PK (2016a) Spatial and temporal dynamics of multidimensional well-being, livelihoods and ecosystem services in coastal Bangladesh. Scientific Data 3:160094
- Adams H, Adger WN, Ahmad S, Ahmed A, Begum D, Matthews Z, Rahman MM, Streatfield PK (2016b) Spatial and temporal dynamics of multidimensional well-being, livelihoods and ecosystem services in coastal Bangladesh. Colchester, Essex: UK Data Archive. https://doi.org/10.5255/UKDA-SN-852179
- Adams H, Kay S (2019) Migration as a human affair. Environ Sci Pol 93: 129–138. https://doi.org/10.1016/j.envsci.2018.10.015
- Adger WN, Adams H, Kay S, Nicholls RJ, Hutton CW, Hanson SE, Rahman MM, Salehin M (2018) Ecosystem services, well-being and deltas:current knowledge and understanding. In: Nicholls RJ,

- Hutton CW, Adger WN, Hanson SE, Rahman MM, Salehin M (eds) Ecosystem Services for Well-Being in deltas: integrated assessment for policy analysis. Springer International Publishing, Cham, pp 3–27. https://doi.org/10.1007/978-3-319-71093-8
- Adnan MSG, Abdullah AYM, Dewan A, Hall JW (2020) The effects of changing land use and flood hazard on poverty in coastal Bangladesh. Land Use Policy 99. https://doi.org/10.1016/j.landusepol.2020.104868
- Adnan MSG, Haque A, Hall JW (2019) Have coastal embankments reduced flooding in Bangladesh? Sci Total Environ 682:405–416. https://doi.org/10.1016/j.scitotenv.2019.05.048
- Alam E, Dominey-Howes D (2015) A new catalogue of tropical cyclones of the northern bay of Bengal and the distribution and effects of selected landfalling events in Bangladesh. Int J Climatol 35:801–835. https://doi.org/10.1002/joc.4035
- Amir MSII, Khan MSA, Khan MMK, Rasul MG, Akram F (2013) Tidal River sediment management—a case study in Southwestern Bangladesh. International Journal of Environmental, Chemical, Ecological, Geological and Geophysical Engineering 7:175–185
- Anderies JM, Rodriguez AA, Janssen MA, Cifdaloz O (2007) Panaceas, uncertainty, and the robust control framework in sustainability science. Proc Natl Acad Sci 104:15194–15199. https://doi.org/10. 1073/pnas.0702655104
- Arto I, Cazcarro I, Markandya A, Hazra S, Bhattacharya RN, Adjei PO-W (2020) Delta economics and sustainability. In: Nicholls RJ, Adger WN, Hutton CW, Hanson SE (eds) Deltas in the Anthropocene. Springer International Publishing, Cham, pp 179–200. https://doi.org/10.1007/978-3-030-23517-8 8
- Auerbach LW, Goodbred SL Jr, Mondal DR, Wilson CA, Ahmed KR, Roy K, Steckler MS, Small C, Gilligan JM, Ackerly BA (2015) Flood risk of natural and embanked landscapes on the Ganges-Brahmaputra tidal delta plain. Nat Clim Chang 5:153–157. https:// doi.org/10.1038/nclimate2472
- BBS (1991) Report of the household income & expenditure survey 1991.

 Bangladesh Bureau of Statistics, Statistical Division, Ministry of Planning
- BBS (2011) Report of the household income & expenditure survey 2010.

 Bangladesh Bureau of Statistics, Statistical Division, Ministry of Planning
- BBS (2012) Yearbook of agricultural statistics of Bangladesh 2012. 24th edn. Statistics and Informatics Division, Ministry of Planning, Government of the People's Republic of Bangladesh, Bangladesh Bureau of Statistics
- BBS (2014) Yearbook of agricultural statistics 2012 (24th series). 24th edn. Statistics and Informatics Division, Ministry of Planning, Government of the People's Republic of Bangladesh, Bangladesh Bureau of Statistics
- BBS, SID, MP (2012) Population and housing census 2011. Socioeconomic and demographic report, Bangladesh Bureau of Statistics, Statistics and Informatics Division, Ministry of Planning
- BDP (2018) Bangladesh Delta plan 2100 (Bangladesh in the 21st century), volume 1: strategy. Government of the People's Republic of Bangladesh, General Economics Division, Bangladesh Planning Commission, Ministry of Planning
- Becker M, Papa F, Karpytchev M, Delebecque C, Krien Y, Khan JU, Ballu V, Durand F, Le Cozannet G, Islam AKMS, Calmant S, Shum CK (2020) Water level changes, subsidence, and sea level rise in the Ganges–Brahmaputra–Meghna delta. Proc Natl Acad Sci 117: 1867–1876. https://doi.org/10.1073/pnas.1912921117
- Bernier Q, Sultana P, Bell AR, Ringler C (2016) Water management and livelihood choices in southwestern Bangladesh. J Rural Stud 45: 134–145. https://doi.org/10.1016/j.jrurstud.2015.12.017
- Black R, Bennett SRG, Thomas SM, Beddington JR (2011) Climate change: migration as adaptation. Nature 478:447–449
- Brown S, Nicholls RJ (2015) Subsidence and human influences in mega deltas: the case of the Ganges–Brahmaputra–Meghna. Sci Total



- Environ 527-528:362-374. https://doi.org/10.1016/j.scitotenv. 2015.04.124
- Caesar J, Janes T, Lindsay A, Bhaskaran B (2015) Temperature and precipitation projections over Bangladesh and the upstream Ganges, Brahmaputra and Meghna systems. Environ Sci Process Impacts 17:1047–1056. https://doi.org/10.1039/C4EM00650J
- Call MA, Gray C, Yunus M, Emch M (2017) Disruption, not displacement: environmental variability and temporary migration in Bangladesh. Glob Environ Chang 46:157–165
- Carling J, Collins F (2018) Aspiration, desire and drivers of migration. J Ethn Migr Stud 44:909–926. https://doi.org/10.1080/1369183X. 2017.1384134
- Castles S (2013) The forces driving global migration. J Intercult Stud 34: 122–140. https://doi.org/10.1080/07256868.2013.781916
- CCC (2009a) Climate change research. Characterizing country settings: development of a base document in the backdrop of climate change impacts. Climate Change Cell, Department of Environment, Ministry of Environment and Forests; Component 4b, CDMP, MoFDM. Month 2009, Dhaka
- CCC (2009b) Impact assessment of climate change and sea level rise on monsoon flooding. Climate Change Cell, Department of Environment, Ministry of Environment and Forests; Component 4b, CDMP, MoFDM. Month 2009, Dhaka
- Chen J, Mueller V (2018) Coastal climate change, soil salinity and human migration in Bangladesh. Nat Clim Chang 8:981–985. https://doi. org/10.1038/s41558-018-0313-8
- Conway D, Schipper ELF (2011) Adaptation to climate change in Africa: challenges and opportunities identified from Ethiopia. Glob Environ Chang 21:227–237. https://doi.org/10.1016/j.gloenvcha.2010.07.
- Czaika M, De Haas H (2014) The globalization of migration: has the world become more migratory? Int Migr Rev 48:283–323. https://doi.org/10.1111/imre.12095
- Dasgupta S, Hossain MM, Huq M, Wheeler D (2015) Climate change and soil salinity: the case of coastal Bangladesh. Ambio 44:815–826. https://doi.org/10.1007/s13280-015-0681-5
- Daw TM, Hicks CC, Brown K, Chaigneau T, Januchowski-Hartley FA, Cheung WWL, Rosendo S, Crona B, Coulthard S, Sandbrook C, Perry C, Bandeira S, Muthiga NA, Schulte-Herbrüggen B, Bosire J, McClanahan TR (2016) Elasticity in ecosystem services: exploring the variable relationship between ecosystems and human well-being. Ecol Soc 21. https://doi.org/10.5751/ES-08173-210211
- De Haas H (2010) Migration and development: a theoretical perspective. Int Migr Rev 44:227–264. https://doi.org/10.1111/j.1747-7379. 2009.00804.x
- Dunn FE, Darby SE, Nicholls RJ, Cohen S, Zarfl C, Fekete BM (2019) Projections of declining fluvial sediment delivery to major deltas worldwide in response to climate change and anthropogenic stress. Environ Res Lett 14:084034. https://doi.org/10.1088/1748-9326/ ab304e
- Francesch-Huidobro M, Dabrowski M, Tai Y, Chan F, Stead D (2017) Governance challenges of flood-prone delta cities: integrating flood risk management and climate change in spatial planning. Prog Plan 114:1–27. https://doi.org/10.1016/j.progress.2015.11.001
- Gain AK, Benson D, Rahman R, Datta DK, Rouillard JJ (2017) Tidal river management in the south West Ganges-Brahmaputra delta in Bangladesh: moving towards a transdisciplinary approach? Environ Sci Pol 75:111–120. https://doi.org/10.1016/j.envsci.2017.05.020
- Gray C, Bilsborrow R (2013) Environmental influences on human migration in rural Ecuador. Demography 50:1217–1241. https://doi. org/10.1007/s13524-012-0192-y
- Gray CL, Mueller V (2012) Natural disasters and population mobility in Bangladesh. Proc Natl Acad Sci 109:6000–6005. https://doi.org/10.1073/pnas.1115944109
- Gurung K, Bhandari H, Paris T (2016) Transformation from Rice farming to commercial aquaculture in Bangladesh:implications for gender,

- food security, and livelihood. Gend Technol Dev 20:49–80. https://doi.org/10.1177/0971852415618747
- Hauer ME, Fussell E, Mueller V, Burkett M, Call M, Abel K, McLeman R, Wrathall D (2020) Sea-level rise and human migration. Nat Rev Earth Environ 1:28–39. https://doi.org/10.1038/s43017-019-0002-9
- Henderson JV, Storeygard A, Deichmann U (2017) Has climate change driven urbanization in Africa? J Dev Econ 124:60–82. https://doi. org/10.1016/j.jdeveco.2016.09.001
- Hino M, Field CB, Mach KJ (2017) Managed retreat as a response to natural hazard risk. Nature Clim Change 7:364–370. https://doi.org/ 10.1038/nclimate3252
- Jonkman SN, Hillen MM, Nicholls RJ, Kanning W, van Ledden M (2013) Costs of adapting coastal Defences to sea-level rise—new estimates and their implications. J Coast Res:1212–1226. https://doi. org/10.2112/JCOASTRES-D-12-00230.1
- Kartiki K (2011) Climate change and migration: a case study from rural Bangladesh. Gend Dev 19:23–38. https://doi.org/10.1080/13552074.2011.554017
- Kebede AS, Nicholls RJ, Allan A, Arto I, Cazcarro I, Fernandes JA, Hill CT, Hutton CW, Kay S, Lázár AN, Macadam I, Palmer M, Suckall N, Tompkins EL, Vincent K, Whitehead PW (2018) Applying the global RCP–SSP–SPA scenario framework at sub-national scale: a multi-scale and participatory scenario approach. Sci Total Environ 635:659–672. https://doi.org/10.1016/j.scitotenv.2018.03.368
- Lázár AN, Adams H, Adger N, Nicholls JR (2017) Model-based short and long term household wellbeing and poverty trajectories for coastal Bangladesh. ESPA Deltas report
- Lazar AN, Clarke D, Adams H, Akanda AR, Szabo S, Nicholls RJ, Matthews Z, Begum D, Saleh AFM, Abedin MA, Payo A, Streatfield PK, Hutton C, Mondal MS, Moslehuddin AZM (2015) Agricultural livelihoods in coastal Bangladesh under climate and environmental change a model framework. Environ Sci Process Impacts 17:1018–1031. https://doi.org/10.1039/C4EM00600C
- Lázár AN, Payo A, Adams H, Ahmed A, Allan A, Akanda AR, Johnson FA, Barbour EJ, Biswas S, Caesar J, Chapman A, Clarke D, Fernandes JA, Haque A, Hossain M, Hunt A, Hutton CW, Kay S, Mukhopadhyay A, Nicholls JR, Saleh AFM, Salehin M, Szabo S, Whitehead P (2018) Integrative analysis applying the Delta dynamic integrated emulator model in south-west coastal Bangladesh. In: Hutton CW, Adger WN, Hanson S, Rahaman M, Salehin M (eds) Nicholls RJ. Ecosystem Services For Well-Being In Deltas, Integrated Assessment For Policy Analysis. Palgrave. ISBN: 978-3-319-71092-1
- Lázár AN, Payo A, Nicholls JR (2019) Delta dynamic integrated emulator model version 1.6 (19 April 2018). University of Southampton, UK. https://doi.org/10.5281/zenodo.3610519
- B-c L (1975) Differential net migration rates and the quality of life. Rev Econ Stat 57:329–337. https://doi.org/10.2307/1923917
- Lokshin M, Bontch-Osmolovski M, Glinskaya E (2010) Work-related migration and poverty reduction in Nepal. Rev Dev Econ 14:323– 332. https://doi.org/10.1111/j.1467-9361.2010.00555.x
- Lumbroso DM, Suckall NR, Nicholls RJ, White KD (2017) Enhancing resilience to coastal flooding from severe storms in the USA: international lessons. Nat Hazards Earth Syst Sci 17:1357–1373. https:// doi.org/10.5194/nhess-17-1357-2017
- Mallick B, Vogt J (2014) Population displacement after cyclone and its consequences: empirical evidence from coastal Bangladesh. Nat Hazards 73:191–212. https://doi.org/10.1007/s11069-013-0803-y
- MathWorks (2017) MATLAB and statistics toolbox release 2017a, 2017a edn. The MathWorks, Inc., Natick, Massachusetts, United States
- McLeman R (2017) Thresholds in climate migration. Popul Environ. https://doi.org/10.1007/s11111-017-0290-2
- Mechler R, Bouwer L (2015) Understanding trends and projections of disaster losses and climate change: is vulnerability the missing link?



- Clim Chang 133:23–35. https://doi.org/10.1007/s10584-014-1141-0
- Mohal N, Hossain MMA (2007) Investigating the impact of relative sea level rise on coastal communities and their livelihoods in Bangladesh. Draft Final Report. Dhaka: Institute of Water Modelling (IWM) and Center for Environmental and Geographic Information Services (CEGIS). Submitted to UK Department for Environment Food and Rural Affairs in May 2007
- Nicholls RJ, Adger WN, Hutton CW, Hanson SE, Lázár AN, Vincent K, Allan A, Tompkins EL, Arto I, Rahman MM, Hazra S, Codjoe SNA (2020) Sustainable deltas in the Anthropocene. In: Nicholls RJ, Adger WN, Hutton CW, Hanson SE (eds) Deltas in the Anthropocene. Springer International Publishing, Cham, pp 247– 279. https://doi.org/10.1007/978-3-030-23517-8 11
- Nicholls RJ, Hutton CW, Adger WN, Hanson S, Rahaman M, Salehin M (2018) Ecosystem services for well-being in deltas: integrated assessment for policy analysis. Palgrave. ISBN: 978-3-319-71092-1
- Nicholls RJ, Hutton CW, Lázár AN, Allan A, Adger WN, Adams H, Wolf J, Rahman M, Salehin M (2016) Integrated assessment of social and environmental sustainability dynamics in the Ganges-Brahmaputra-Meghna delta, Bangladesh. Estuar Coast Shelf S 183:370–381
- Paul BG, Vogl CR (2011) Impacts of shrimp farming in Bangladesh: challenges and alternatives. Ocean Coast Manage 54:201–211. https://doi.org/10.1016/j.ocecoaman.2010.12.001
- Paul SK, Routray JK (2010) Flood proneness and coping strategies: the experiences of two villages in Bangladesh. Disasters 34:489–508. https://doi.org/10.1111/j.1467-7717.2009.01139.x
- Payo A, Lázár AN, Clarke D, Nicholls RJ, Bricheno L, Mashfiqus S, Haque A (2017) Modeling daily soil salinity dynamics in response to agricultural and environmental changes in coastal Bangladesh. Earth's Future 5:495–514. https://doi.org/10.1002/2016EF000530
- Pethick J, Orford JD (2013) Rapid rise in effective sea-level in Southwest Bangladesh: its causes and contemporary rates. Glob Planet Chang 111:237–245. https://doi.org/10.1016/j.gloplacha.2013.09.019
- Rahman M, Dustegir M, Karim R, Haque A, Nicholls RJ, Darby SE, Nakagawa H, Hossain M, Dunn FE, Akter M (2018) Recent sediment flux to the Ganges-Brahmaputra-Meghna delta system. Sci Total Environ 643:1054–1064. https://doi.org/10.1016/j.scitotenv. 2018.06.147
- Roy K, Gain AK, Mallick B, Vogt J (2017) Social, hydro-ecological and climatic change in the southwest coastal region of Bangladesh. Reg Environ Chang 17:1895–1906. https://doi.org/10.1007/s10113-017-1158-9
- Safra de Campos R, Codjoe SNA, Adger WN, Mortreux C, Hazra S, Siddiqui T, Das S, Atiglo DY, Bhuiyan MRA, Rocky MH, Abu M (2020) Where people live and move in deltas. In: Nicholls RJ, Adger WN, Hutton CW, Hanson SE (eds) Deltas in the Anthropocene. Springer International Publishing, Cham, pp 153–177. https://doi.org/10.1007/978-3-030-23517-8
- Seijger C, Douven W, van Halsema G, Hermans L, Evers J, Phi HL, Khan MF, Brunner J, Pols L, Ligtvoet W, Koole S, Slager K, Vermoolen MS, Hasan S, Hoang VTM (2017) An analytical framework for strategic delta planning: negotiating consent for long-term sustainable delta development. J Environ Plan Manag 60:1485– 1509. https://doi.org/10.1080/09640568.2016.1231667

- Sohel MSI, Ullah MH (2012) Ecohydrology: a framework for overcoming the environmental impacts of shrimp aquaculture on the coastal zone of Bangladesh. Ocean Coast Manage 63:67–78. https://doi.org/10.1016/j.ocecoaman.2012.03.014
- SRDI (2012) Saline soils of Bangladesh. SFSDP Program. Soil Resource Development Institute, Ministry of Agriculture, Farmgate, Dhaka, Bangladesh
- Syvitski JPM, Kettner AJ, Overeem I, Hutton EWH, Hannon MT, Brakenridge GR, Day J, Vorosmarty C, Saito Y, Giosan L, Nicholls RJ (2009) Sinking deltas due to human activities. Nat Geosci 2:681–686. https://doi.org/10.1038/ngeo629
- Toufique KA, Turton C (2002) Hands not land: how livelihoods are changing in rural Bangladesh. Bangladesh Institute of Development Studies. ISBN:1-86192-492-5
- UN (2015) World population prospects (2017 revision). United Nations, DESA Population Division. https://population.un.org/wpp/. Accessed 18 October 2018
- WARPO (2005) Impact assessment of climate change on the coastal zone of Bangladesh. Water Resources Planning Organization (WARPO), Dhaka, Bangladesh
- Welch AC, Nicholls RJ, Lázár AN (2017) Evolving deltas: coevolution with engineered interventions. Elementa Sci Anthrop 5:49. https:// doi.org/10.1525/elementa.128
- Whitehead PG, Barbour E, Futter MN, Sarkar S, Rodda H, Caesar J, Butterfield D, Jin L, Sinha R, Nicholls R, Salehin M (2015) Impacts of climate change and socio-economic scenarios on flow and water quality of the Ganges, Brahmaputra and Meghna (GBM) river systems: low flow and flood statistics. Environ Sci Process Impacts 17:1057–1069. https://doi.org/10.1039/C4EM00619D
- Wiederkehr C, Schröter M, Adams H, Seppelt R, Hermans K (2019) How does nature contribute to human mobility? A conceptual framework and qualitative analysis. Ecol Soc 24:31. https://doi.org/10.5751/ ES-11318-240431
- Poverty and Equity Data Portal Bangladesh: People living on less than \$1.90 a day (2017) http://povertydata.worldbank.org/poverty/country/BGD. Accessed 01/08/2017
- World Bank (2020) Data portal: GDP growth (annual %) Bangladesh. https://data.worldbank.org/indicator/NY.GDP.MKTP.KD.ZG? locations=BD. Accessed 14/01/2020 2020
- Wright H, Kristjanson P, Bhatta G (2012) Understanding adaptive capacity: sustainable livelihoods and food security in coastal Bangladesh. Working paper no 32. CGIAR research program on climate change, agriculture and food security
- Younus MAF (2017) An assessment of vulnerability and adaptation to cyclones through impact assessment guidelines: a bottom-up case study from Bangladesh coast. Nat Hazards 89:1437–1459. https:// doi.org/10.1007/s11069-017-3027-8
- Zevenbergen C, Khan SA, van Alphen J, Terwisscha van Scheltinga C, Veerbeek W (2018) Adaptive delta management: a comparison between the Netherlands and Bangladesh Delta program. Int J River Basin Manag 16:299–305. https://doi.org/10.1080/15715124.2018. 1433185

Publisher's note Springer Nature remains neutral with regard to jurisdictional claims in published maps and institutional affiliations.

